Exhibit 1: Site Location

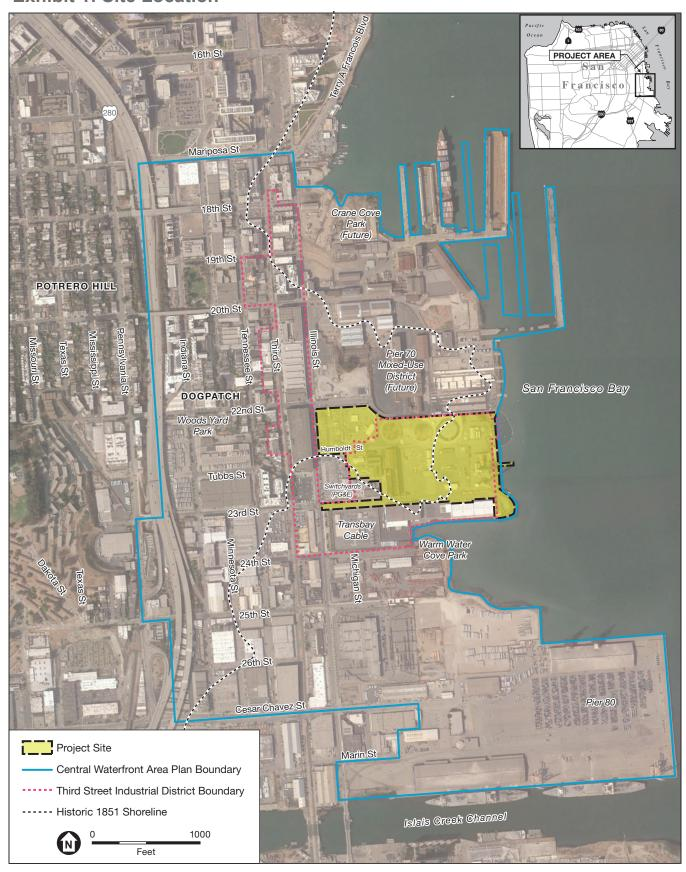
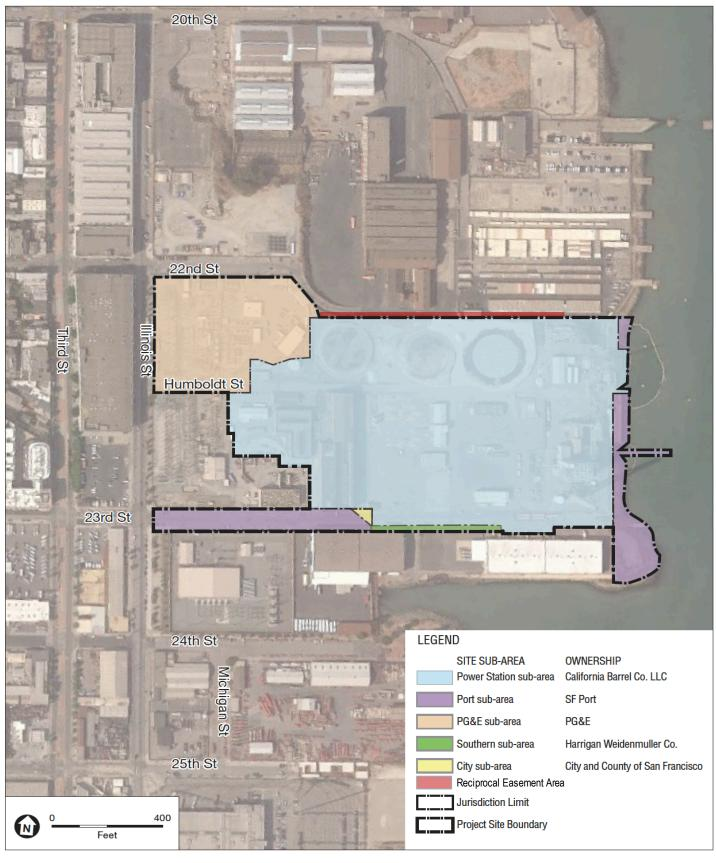




Exhibit 3: Property Ownership



SOURCE: Perkins+Will 2017; Google Earth, 2017; ESA, 2018

Potrero Power Station Mixed-Use Development Project

Project Site Sub-Areas and Ownership

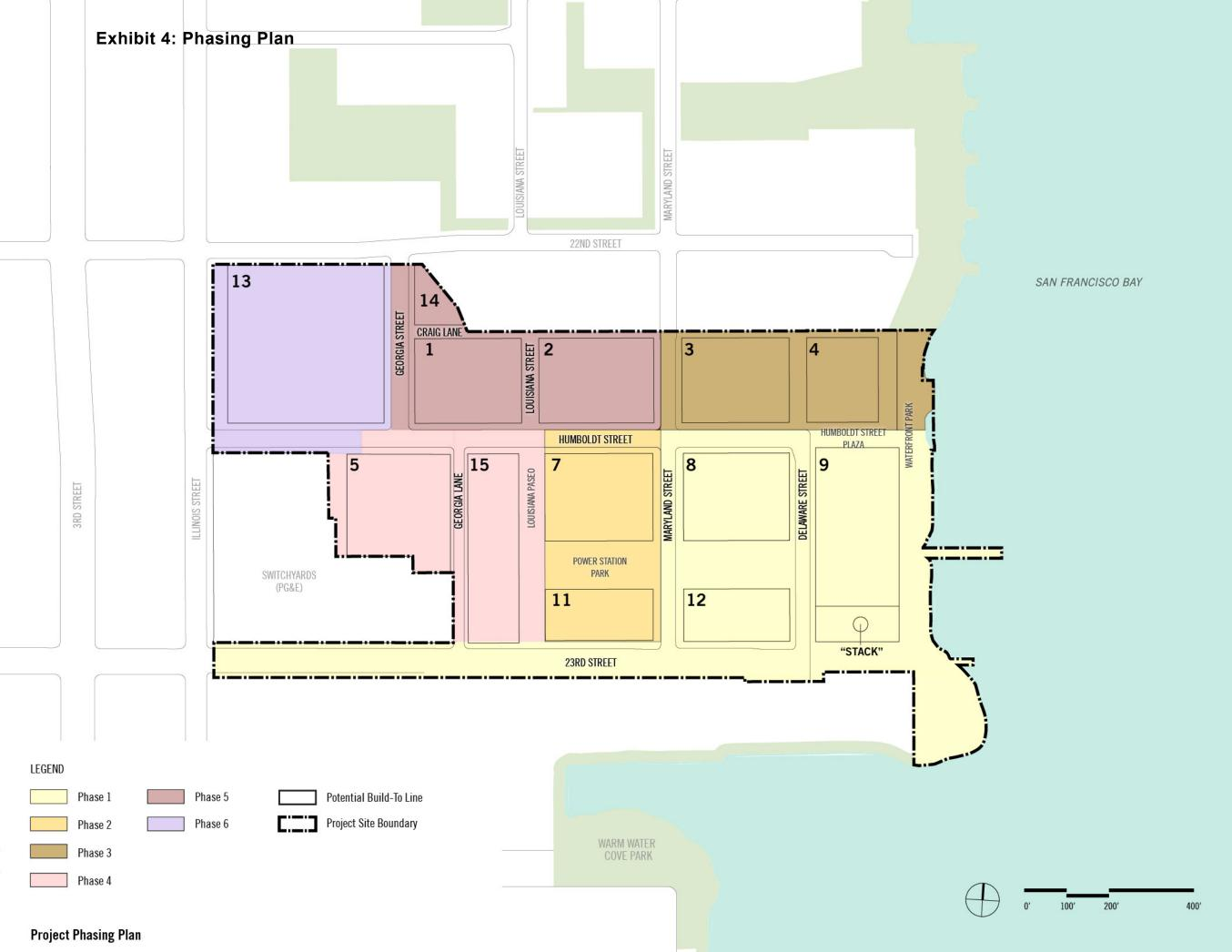


Exhibit 5: Public Trust Easement Option



- Waterfront Open Spaces: Section 4.16-4.19
- 2 Humboldt Street Plaza: Section 4.24
- (3) Block 9 Open Space: Section 4.22-4.23
- 4 Stack Plaza: Section 4.21
- (5) The Point: Section 4.20
- 6 Power Station Park East: Section 4.28
- (7) Power Station Park West: Section 4.29
- (8) Louisiana Paseo: Section 4.30
- Rooftop U-10 Soccer Field: Section 4.31
 Rooftop Soccer Field will be at the District Parking Garage, which may be at Block 1, Block 5, or Block 13

(10) Illinois Street Plaza: Section 4.32

Port Lands = 1.6 acres

Public Trust Easement Parcel = 2.0 acres (Waterfront Open Spaces = 0.9 acres, 23rd Street ROW = 0.9 acres, Other = 0.2 acres)