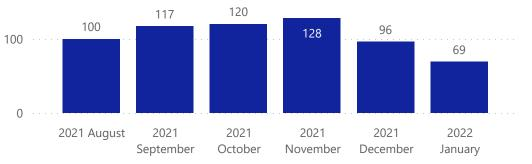
Police Incidents within the Safety Zone

The data shown below is public police incident data from the Open Data Portal here: <u>https://data.sfgov.org/Public-Safety/Police-Department-Incident-Reports-2018-to-</u> <u>Present/wg3w-h783</u>. Incidents within the Safety Zone (shown at the right) are presented below.

Note: Data was last updated on 2/04/2022, and data is only shown through the last complete month. Counts for previous months may increase in future reporting, as additional incidents may be added to the database.

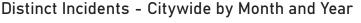


Distinct Incidents in Safety Zone in Last Six Months

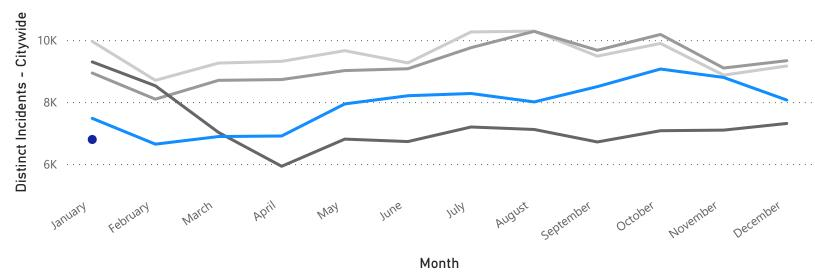


Year ● 2018 ● 2019 ● 2020 ● 2021 ● 2022





Year ● 2018 ● 2019 ● 2020 ● 2021 ● 2022





Police Incidents in January 2022

Incident Category	Distinct Incidents in Safety Zone	Distinct Incidents - Citywide
Larceny Theft	23	2,452
Malicious Mischief	13	664
Other Miscellaneous	13	554
Non-Criminal	8	469
Burglary	7	505
Assault	4	481
Motor Vehicle Theft	3	634
Forgery And Counterfeiting	2	16
Fraud	2	161
Other	2	102
Other Offenses	2	95
Recovered Vehicle	2	502
Robbery	2	156
Suspicious Occ	2	188
Case Closure	1	21
Drug Offense	1	131
Offences Against The Family And Children	1	97
Suicide	1	4
Warrant	1	177
		8
Arson		32
Civil Sidewalks		1
Courtesy Report		23
Disorderly Conduct		128
Drug Violation		1
Embezzlement		7
Fire Report		16
Human Trafficking (A), Commercial Sex Acts		1
Lost Property		177
Miscellaneous Investigation		107
Missing Person		116
Prostitution		2
Rape		3
Sex Offense		6
Stolen Property		43
Traffic Collision		20
Traffic Violation Arrest		53
Vandalism		24
		6
Vehicle Impounded		
Vehicle Misplaced		3
Weapons Carrying Etc		36
Weapons Offense Total	<u> </u>	
iotai	69	6,793



Additional notes: Data provided are distinct incident report counts for the timeframe and geography requested, as aggregated through the publically available incident reports dataset housed by DataSF (link below.) This dataset applies a geo-anonymization technique that places all incidents at a nearest intersection, therefore additional incidents from up to 1 block outside of the noted geographic boundaries may be included in this data. Certain confidential incident reports (for example, restraining order violations, child abuse, and others) may not be included in the data set to protect victims from re-identification. Juvenile data is not included in this dataset per W&I Code Sec 827. Further dataset documentation can be found here: https://bit.ly/2x7Ta2P

Data Source: <u>https://data.sfgov.org/Public-Safety/Police-Department-Incident-Reports-2018-to-Present/wg3w-h783</u>