

WATERFRONT RESILIENCE PROGRAM

Today's Update Includes



- Community
 Engagement Updates
- Overview of risks facing the Embarcadero waterfront
- Post-Multi-Hazard Risk Assessment planning work
- Embarcadero Early Projects
- Q&A
- Next Steps





COMMUNITY-DRIVEN RESILIENCE

Engagement By the Numbers



- Connected with tens of thousands of people since 2017
- Approximately **3,000** monthly eNewsletter subscribers
- 165+ community and digital events
- 4 million+ impressions on WRP content on the Port's social media accounts

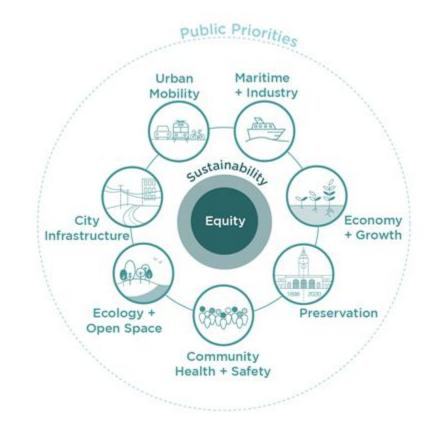


LEARNINGS FROM THE ENGAGEMENTS (2017 – PRESENT)

Community Input Helped Define the WRP

- Focus on life safety & emergency response
- Prioritize assets most loved by the community and most important to the city
- Put people first
 Assets and services most

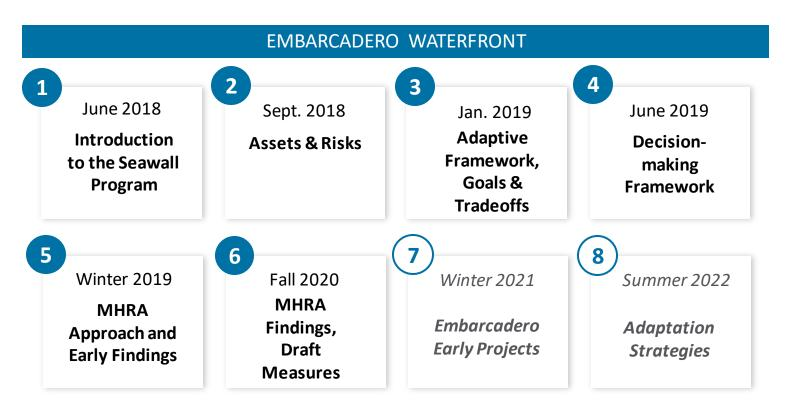
Assets and services most prioritized: housing, disaster recovery facilities, utilities, transportation and businesses





WRP COMMUNITY AND STAKEHOLDER ENGAGEMENT

Community Meeting Series – 6 meetings since 2018

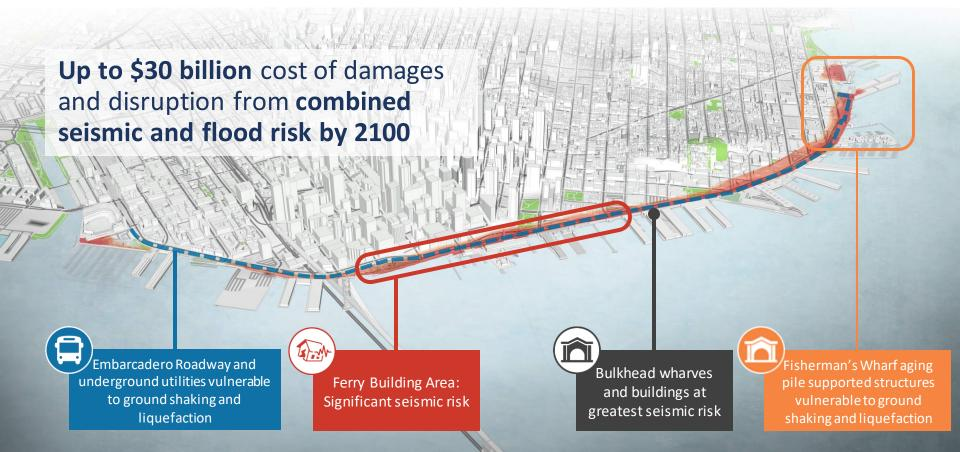






EARTHQUAKE RISKS FACING THE EMBARCADERO

Embarcadero Multi-Hazard Risk Analysis (MHRA) Findings



FLOOD HAZARDS FACING THE EMBARCADERO

Embarcadero Multi-Hazard Risk Analysis (MHRA) Findings



DISASTER RESPONSE EXERCISE

Summer 2021











Confirmed the importance of Port's berths, piers and wharves for moving people and supplies, the Port's role in waterfront recovery, and the importance of the Embarcadero Roadway



WATERFRONT RESILIENCE PROGRAM EFFORTS



ADAPTATION STRATEGIES DEVELOPMENT OVERVIEW

Waterfront-wide Resilience efforts that will address risk over the next few decades

Based on findings from the MHRA and stakeholder engagement work, the WRP team is formulating geographically-focused adaptation strategies.







CONSTRUCTION PROJECTS

POLICIES

ADAPTATION PLANNING





DEFINING EMBARCADERO EARLY PROJECTS

Goals for Embarcadero Early Projects



Identify
Critical Projects for
Early Implementation



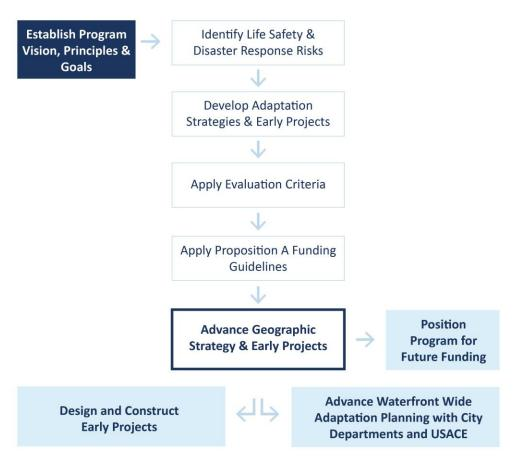
Prioritize Life Safety + Emergency Response



Near-Term Flood Defenses



WATERFRONT RESILIENCE PROGRAM DECISION FRAMEWORK





EVALUATION CRITERIA

35 individual criteria across five categories, developed with community input



Feasibility & Performance



Society & Equity



Economic & Financial



Environmental



Governance & Partnerships



PROPOSITION A FUNDING GUIDELINES





 Are we focusing investment on Life Safety and Disaster Response?



Funding

- Is more analysis or planning needed?
- Are there other funding sources such as private equity or public financing that can pay for improvements?



Partnerships

- Are projects planned by other City agencies that would allow delivery in partnership?
- Does the Port have a longterm tenant or development partner the Port can partner with to build improvements?



Society & Equity

- Is investment prioritized for improvements that benefit the whole city?
- Are safety improvements spread across the Embarcadero Seawall area in an even manner?



EMBARCADERO EARLY PROJECTS LIST



- 11 advancing straight to pre-design (needs assessment) using Proposition A funding
- **5** advancing through a geographic strategy for the stretch between Piers 19 and 41
- **7** advancing through coordination with long-term Port tenants, capital programs, and City agency coordination



Proposition A Predesign

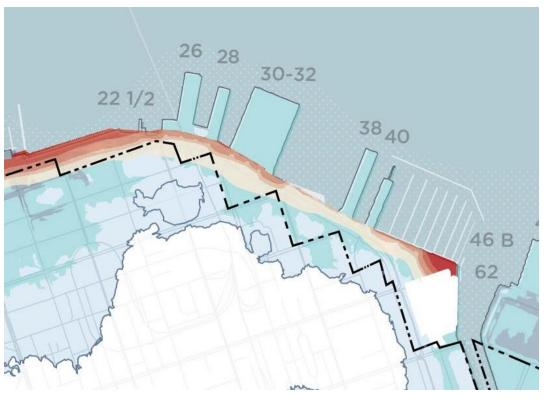
Coordination with Long-term Tenants,Capital Programs and City Agencies

PROJECT LIST:

- 1 Joint Operations Security Center and Fuel Dock Reliability Project
- 2 Wharf J9 Replacement and Resilient Shoreline Project
- 3 Taylor Street Seawall Earthquake Stabilization Project
- 4 Pier 45 Apron Earthquake Safety Retrofit and Flood Risk Reduction
- 5 Pier 43-1/2 Seawall and Wharf Earthquake Safety Project
- 6 Pier 41 Seawall Earthquake Stabilization and Wharf Retrofit
- 7 Pier 39 Seawall Earthquake Stabilization & Wharf Retrofit/Replacement
- B Pier 33 to 35 Seawall and Wharf Earthquake Reliability Project
- 9 Pier 31-1/2 Bulkhead Wall and Wharf Earthquake Safety Retrofit
- 10 Pier 27 Seawall and Wharf Earthquake Reliability Project
- 11 Pier 15 Bulkhead Wall and Wharf Earthquake Safety Retrofit
- 12 Pier 9 Bulkhead Wall and Wharf Earthquake Safety Retrofit
- 13 Pier 9 Historic Shed Building Earthquake Safety Retrofit Project
- 14 Pier 1 Bulkhead Wall and Wharf Earthquake Reliability Project
- 15 Ferry Building Seawall & Substructure Earthquake Reliability
- 16 Agriculture Building Bulkhead Wall and Wharf Earthquake Safety
- 17 Pier 5 to Pier 22-1/2 Near-Term Coastal Flood Risk Reduction Project
- 18 Pier 24 to Pier 28-1/2 Bulkhead Wall and Wharf Earthquake Safety
- 19 EFWS, Intake Tunnel #1 Earthquake Reliability Project
- 20 Seals Plaza / South Beach Harbor Seawall Earthquake Stabilization Project
- 21 Pier Fire Suppression & Waterside Evacuation Improvements
- 22 EFWS, Fireboat Manifold Earthquake Reliability Projects
- 23 Pier Utility Connection Earthquake Retrofits at Seawall

SOUTH BEACH

Risks

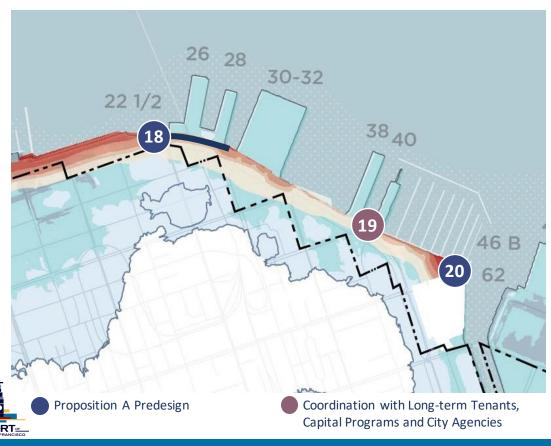


EARTHQUAKE & FLOOD RISKS

- Better soils under Seawall
- Lateral spreading risk:
 LOW (More stable shoreline)
- Bulkhead Wharf EQ risk: HIGH (ground shaking)
- Embarcadero EQ risk: MODERATE (Fill liquefaction)
- Coastal Flood SLR risk: EMERGING

SOUTH BEACH

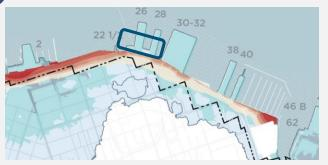
Early Projects



- Pier 24 to Pier 28-1/2
 Bulkhead Wall and Wharf
 Substructure
 Earthquake Safety Retrofit
 Project
- 19 Emergency Fire Water
 System, Intake Tunnel #1
 Earthquake Reliability
 Project
- Seals Plaza / South Beach
 Harbor Seawall Earthquake
 Stabilization Project

PIER 24 to PIER 28-1/2 BULKHEAD WALL AND WHARF STRUCTURE EARTHQUAKE SAFETY PROJECT

18



Cost Range: \$5-25M

Project Duration: 2-4 Years

Complexity: Low



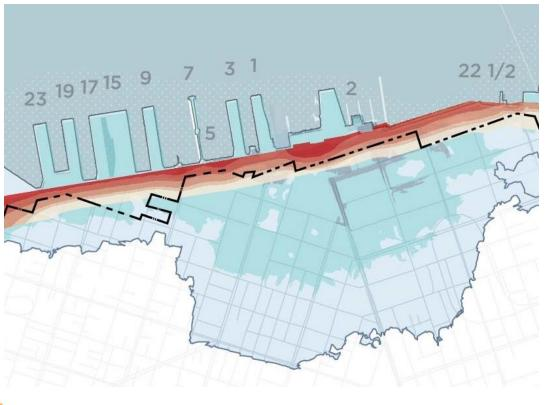


- The bulkheads located between Pier 24 and Pier 28 ½ are some of the oldest on the waterfront.
- This project focuses on improving earthquake safety by retrofitting the wall and wharf substructures to reduce damage.



FERRY BUILDING / FORMER YERBA BUENA COVE

Risks

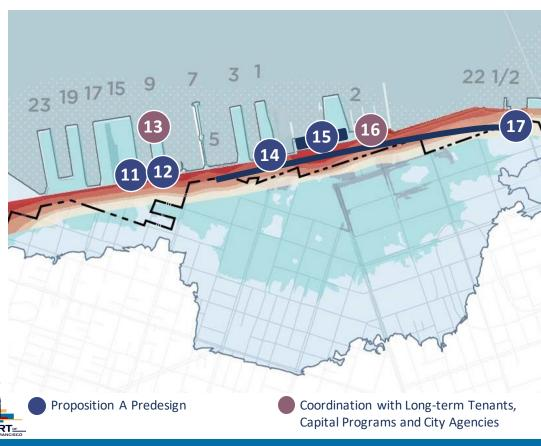


EARTHQUAKE & FLOOD RISKS

- Thick Bay Mud & deep bedrock
- Lateral spreading risk: V. HIGH
- Bulkhead Wharf EQ risk: HIGH (lateral spreading + shaking)
- Embarcadero EQ risk: HIGH (lateral spreading + liquefaction)
- Coastal Flood SLR risk: TODAY (lowest area of Embarcadero)

FERRY BUILDING / FORMER YERBA BUENA COVE

Early Projects

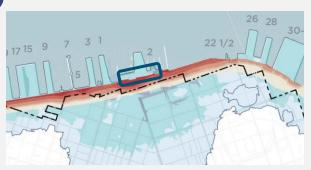


- Pier 15 Bulkhead Wall and Wharf
 Substructure Earthquake Safety Retrofit
 Project
- Pier 9 Bulkhead Wall and Wharf Substructure Earthquake Safety Retrofit Project
- Pier 9 Historic Shed Building Earthquake Safety Retrofit Project
- Pier 1 Bulkhead Wall and Wharf Substructure Earthquake Reliability Project
- Ferry Building Seawall and Substructure Earthquake Reliability Project
- Agriculture Building Bulkhead Wall and Wharf Substructure Earthquake Safety Project
- Pier 5 to Pier 22-1/2 Near-Term Coastal Flood Risk Reduction Project

23

FERRY BUILDING SEAWALL AND SUBSTRUCTURE EARTHQUAKE RELIABILITY PROJECT

15



Cost Range: \$60-230M

Project Duration: 4-7 Years

Complexity: High



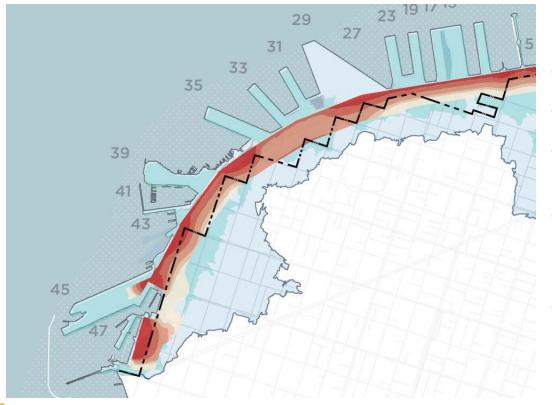


- This project will improve earthquake safety and disaster response capacity by strengthening the Seawall and substructure at the Ferry Building area
- The strengthening is also intended to support interim flood protection and later sea level rise adaptation
- Stakeholders consistently cited the Ferry Building as one of the most important structures to protect



NORTHEAST WATERFRONT AND FISHERMAN'S WHARF

Risks

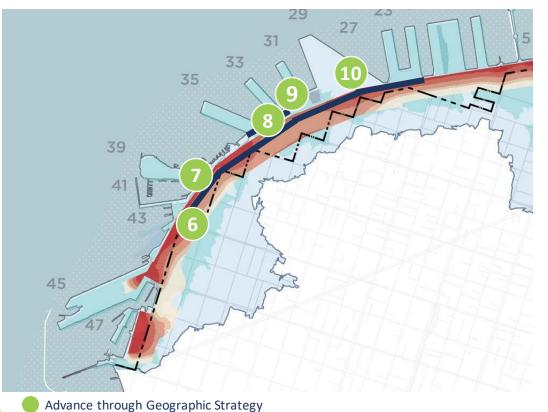


EARTHQUAKE & FLOOD RISKS

- Thinner layers of poor soils
- Lateral spreading risk: HIGH
- Bulkhead Wharf EQ risk: HIGH (lateral spreading + shaking)
- Embarcadero EQ risk: HIGH (lateral spreading + liquefaction)
- Coastal Flood SLR risk: EMERGING (some lower spots)

PIER 19 TO 41 SEAWALL IMPROVEMENT AND RESILIENT SHORELINE STRATEGY

Geographic Strategy and Potential Early Projects

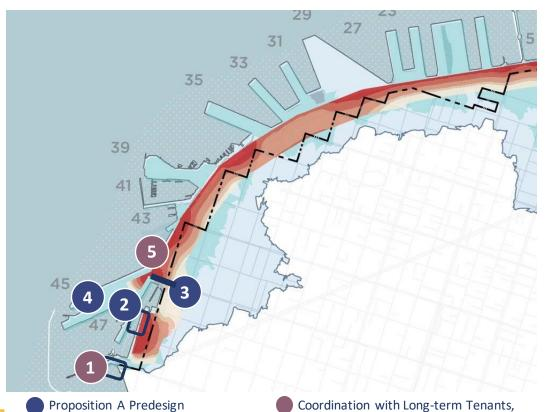


6 Pier 41 Seawall Earthquake
Stabilization and Wharf Retrofit

- Pier 39 Seawall Earthquake Stabilization & Wharf Retrofit/ Replacement
- 8 Pier 33 to 35 Seawall and Wharf Earthquake Reliability Project \
- 9 Pier 31-½ Bulkhead Wall and Wharf Earthquake Safety Retrofit
- Pier 27 Seawall and Wharf Earthquake Reliability Project

FISHERMAN'S WHARF

Early Projects

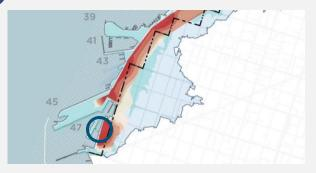


Capital Programs and City Agencies

- Joint Operations Security Center and Fuel Dock Reliability Project
- Wharf J9 Replacement and Resilient Shoreline Project
- Taylor Street Seawall
 Earthquake Stabilization Project
- 4 Pier 45 Apron Earthquake Safety Retrofit and Interim Flood Risk Reduction Project
- Pier 43-1/2 Seawall and Wharf Earthquake Safety Project

WHARF J9 REPLACEMENT AND RESILIENT SHORELINE PROJECT

2



Cost Range: \$15-60M

Project Duration: 3-5 Years

Complexity: Moderate





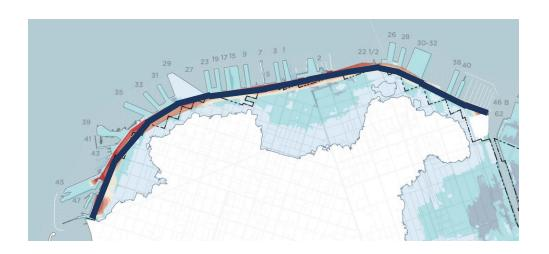


- Wharf J9 is a timber bulkhead and wharf with smallvessel berths for the fishing industry.
- This Project is an opportunity to revitalize and reopen this space with a new wharf and bulkhead that is stable in an earthquake.
- Ideas developed in this project can be used to inform other areas of the Fisherman's Wharf shoreline.



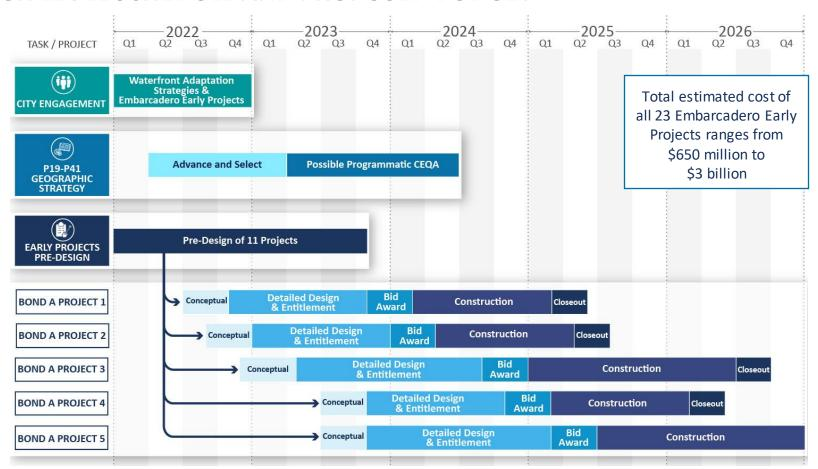
WATERFRONT WIDE

Early Projects



- Pier Fire Suppression & Waterside Evacuation Improvements
- EFWS Fireboat Manifold Earthquake Reliability Projects
- Pier & Wharf Utility
 Connection Earthquake
 Retrofit at Seawall Project

HIGH LEVEL SCHEDULE AND PROPOSED BUDGET





NEXT STEPS



- Advance planning for the entire waterfront
- Detailed focus on Piers 19-41 Geography
- Needs assessment and alternatives analysis of a suite of Embarcadero Early Projects
- Advance other Early Projects through coordination with city departments and long-term tenants
- Updates as the Port advances projects into final design and construction



KEEP UP WITH THE PORT



- Sign up for the WRP eNewsletter at <u>sfport.com/ wrp</u>
- More on Embarcadero Early Projects at <u>sfport.com/projects-</u> <u>programs/wrp/embarcadero-early-projects</u>



