NPS Form 10-900-a (10-90) United States Department of the Interior National Park Service NATIONAL REGISTER OF HISTORIC PLACES CONTINUATION SHEET Photographs Port of San Francisco Embarcadero Historic District Page 1 Original Negatives are held at the Port of San Francisco, Pier 1, San Francisco, California.

All photographs were taken by Brian Vahey during February 2002, except for Photo 3 and Photo 13, which were taken by Michael Corbett in September 2002.

Photo 1. Overview of the Port of San Francisco with view of the city in the background, view northwest; Port of San Francisco Embarcadero Historic District. Roll BRV-7, Negative 18A.

Photo 2. Pier 45, Sheds A and B: Embarcadero facades, view east; Port of San Francisco Embarcadero Historic District. Roll BRV-1, Negative 4.

Photo 3. Pier 29, 31, and 33: Embarcadero facades, view north; Port of San Francisco Embarcadero Historic District. Roll BRV-2, Negative 3.

Photo 4. Pier 35, interior; Port of San Francisco Embarcadero Historic District. View northeast. Roll MRC-1, Negative 9.

Photo 5. Pier 31, outshore end, view south; Port of San Francisco Embarcadero Historic District. Roll BRV-4, Negative 27A.

Photo 6. Pier 29 Annex, office Building Pier 29, Pier 27: Embarcadero facades, view southeast; Port of San Francisco Embarcadero Historic District. Roll BRV-2, Negative 4.

Photo 7. Pier 23 Restaurant, Pier 23, Pier 19, Ferry Building: Embarcadero facades, view southeast; Port of San Francisco Embarcadero Historic District. Roll BRV-2, Negative 6.

Photo 8. Pier 23, outshore end, view north; Port of San Francisco Embarcadero Historic District. Roll BRV-5, Negative 5.

Photo 9. Pile Driving Rig No. 3: berthed at Pier 23; Port of San Francisco Embarcadero Historic District. Roll BRV-5, Negative 6.

Photo 10. Piers 19, 17, 15 and 9: outshore ends, view south; Port of San Francisco Embarcadero Historic District. Roll BRV-5, Negative 8.

Photo 11. Pier 17; outshore perspective, view south; Port of San Francisco Embarcadero Historic District. Roll BRV-5, Negative 10.

NPS Form 10-900-a (10 - 90)

United States Department of the Interior National Park Service

NATIONAL REGISTER OF HISTORIC PLACES CONTINUATION SHEET

Photographs

January 2006 Port of San Francisco Embarcadero Historic District Page 2 _____

Photo 12. Pier 9 bulkhead building: Embarcadero façade, view east; Port of San Francisco Embarcadero Historic District. Roll BRV-2, Negative 20.

Photo 13. Piers 5 and 3, Ferry Building: Embarcadero facades, view southeast; Port of San Francisco Embarcadero Historic District. Roll BRV-2, Negative 28.

Photo 14. Ferry Building work in progress: Embarcadero perspective, view southeast; Port of San Francisco Embarcadero Historic District. Roll BRV-3, Negative 4.

Photo 15. Agriculture Building and Ferry Building: Embarcadero facades, view north; Port of San Francisco Embarcadero Historic District. Roll MRC-1, Negative 13.

Photo 16. Pier 22 1/2: Embarcadero façade, view northeast; Port of San Francisco Embarcadero Historic District. Roll BRV-3, Negative 12.

Photo 17. Pier 28, Pier 26 Annex, Pier 26, Pier 24 Annex: Embarcadero facades, view northeast; Port of San Francisco Embarcadero Historic District. Roll BRV-3, Negative 17.

Photo 18. Pier 28; outshore perspective, view southwest; Port of San Francisco Embarcadero Historic District. Roll BRV-5, Negative 35.

Photo 19. Pier 40; outshore perspective, view northwest; Port of San Francisco Embarcadero Historic District. Roll BRV-6, Negative 18.

Photo 20. Pier 48, Shed A: In shore perspective, view northeast; Port of San Francisco Embarcadero Historic District. Roll BRV-4, Negative 13A.

Original Negatives are held at the Port of San Francisco, Pier 1, San Francisco, California.

All photographs were taken by Brian Vahey during February 2002, except for Photo 3 and Photo 13, which were taken by Michael Corbett in September 2002.



Photo 1. Overview of the Port of San Francisco with view of the city in the background, view northwest; Port of San Francisco Embarcadero Historic District. Roll BRV-7, Negative 18A.



Photo 2. Pier 45, Sheds A and B: Embarcadero facades, view east; Port of San Francisco Embarcadero Historic District. Roll BRV-1, Negative 4.



Photo 3. Pier 29, 31, and 33: Embarcadero facades, view north; Port of San Francisco Embarcadero Historic District. Roll BRV-2, Negative 3.



Photo 4. Pier 35, interior; Port of San Francisco Embarcadero Historic District. View northeast. Roll MRC-1, Negative 9.



Photo 5. Pier 31, outshore end, view south; Port of San Francisco Embarcadero Historic District. Roll BRV-4, Negative 27A.



Photo 6. Pier 29 Annex, office Building Pier 29, Pier 27: Embarcadero facades, view southeast; Port of San Francisco Embarcadero Historic District. Roll BRV-2, Negative 4.



Photo 7. Pier 23 Restaurant, Pier 23, Pier 19, Ferry Building: Embarcadero facades, view southeast; Port of San Francisco Embarcadero Historic District. Roll BRV-2, Negative 6.



Photo 8. Pier 23, outshore end, view north; Port of San Francisco Embarcadero Historic District. Roll BRV-5, Negative 5.



Photo 9. Pile Driving Rig No. 3: berthed at Pier 23; Port of San Francisco Embarcadero Historic District. Roll BRV-5, Negative 6.



Photo 10. Piers 19, 17, 15 and 9: outshore ends, view south; Port of San Francisco Embarcadero Historic District. Roll BRV-5, Negative 8.



Photo 11. Pier 17; outshore perspective, view south; Port of San Francisco Embarcadero Historic District. Roll BRV-5, Negative 10.



Photo 12. Pier 9 bulkhead building: Embarcadero façade, view east; Port of San Francisco Embarcadero Historic District. Roll BRV-2, Negative 20.



Photo 13. Piers 5 and 3, Ferry Building: Embarcadero facades, view southeast; Port of San Francisco Embarcadero Historic District. Roll BRV-2, Negative 28.



Photo 14. Ferry Building work in progress: Embarcadero perspective, view southeast; Port of San Francisco Embarcadero Historic District. Roll BRV-3, Negative 4.




Photo 15. Agriculture Building and Ferry Building: Embarcadero facades, view north; Port of San Francisco Embarcadero Historic District. Roll MRC-1, Negative 13.



Photo 16. Pier 22 ¹/₂: Embarcadero façade, view northeast; Port of San Francisco Embarcadero Historic District. Roll BRV-3, Negative 12.




Photo 17. Pier 28, Pier 26 Annex, Pier 26, Pier 24 Annex: Embarcadero facades, view northeast; Port of San Francisco Embarcadero Historic District. Roll BRV-3, Negative 17.




Photo 18. Pier 28; outshore perspective, view southwest; Port of San Francisco Embarcadero Historic District. Roll BRV-5, Negative 35.




Photo 19. Pier 40; outshore perspective, view northwest; Port of San Francisco Embarcadero Historic District. Roll BRV-6, Negative 18.



Photo 20. Pier 48, Shed A: In shore perspective, view northeast; Port of San Francisco Embarcadero Historic District. Roll BRV-4, Negative 13A.