

► Encourage neighborhood vitality, character, and diversity with more mixed-income housing



COMMUNITY AND SOCIAL EQUITY



Adapt buildings, open spaces, and services for flooding that ensure safety and preparedness of the district and city in the case of a flood emergency



COMMUNITY AND SOCIAL EQUITY

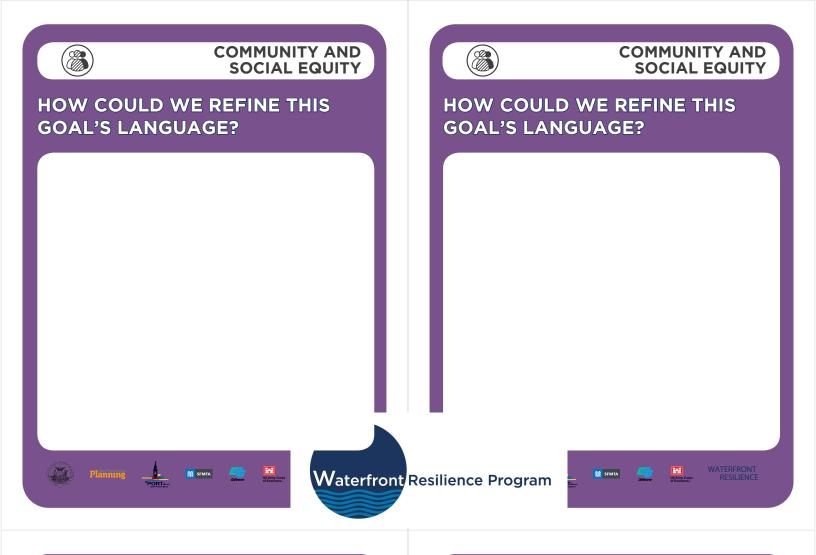


▶ Develop equitable solutions with and for a wide variety of community members, including youth, seniors, families and people of color



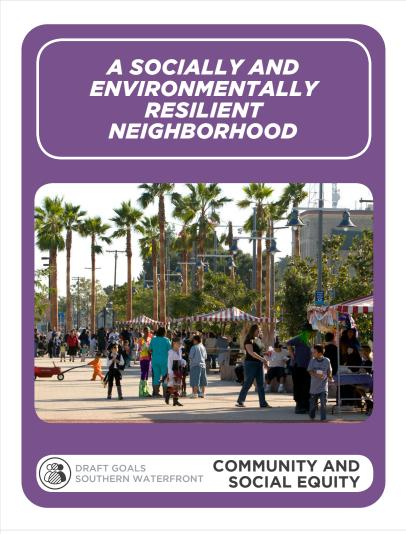
COMMUNITY AND SOCIAL EQUITY


DRAFT GOALS COMMUNITY AND
SOCIAL EQUITY



























▶ Build a long-lasting basis of support with a transparent, authentic engagement process



GOVERNANCE



 Engage with youth to build long-term understanding, capacity, and stewardship



DRAFT GOALS SOUTHERN WATERFRONT

GOVERNANCE



► Acknowledge the significance of the newly designated African American Cultural District at Bayview Hunters Point, and other cultural groups, as central to developing future visions



GOVERNANCE

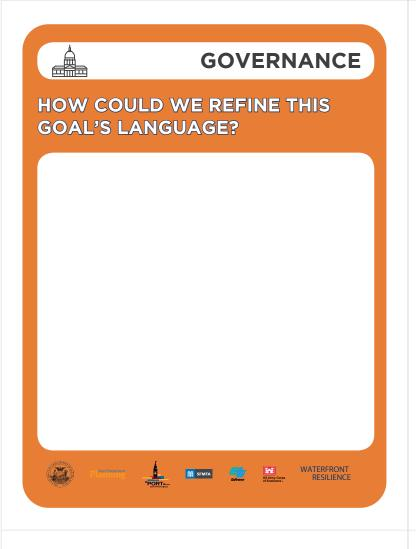


▶ Identify and share individual histories and stories about Islais Creek to inform the Strategy



DRAFT GOALS SOUTHERN WATERFRONT

GOVERNANCE












GOVERNANCE


DRAFT GOALS SOUTHERN WATERFRONT




DRAFT GOALS SOUTHERN WATERFRONT

GOVERNANCE

















► Adapt key transportation facilities to flooding to maintain operations, service and connectivity



TRANSPORTATION



Improve connectivity between Bayview and other neighborhoods



TRANSPORTATION



Improve pedestrian and bike connections to provide resilience during near term periodic flood events.



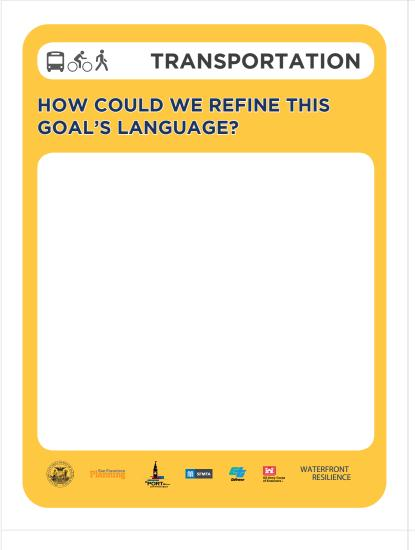
TRANSPORTATION



► Create accessible transportation between the waterfront, the City and the region



TRANSPORTATION












A TRANSPORTATION SYSTEM THAT IS RESILIENT AND ADAPTABLE TO FLOOD RISK



TRANSPORTATION


















► Identify solutions and strategies that benefit the entire Islais Creek watershed



ENVIRONMENT



Prioritize nature-based solutions and green infrastructure to mitigate floods, improve stormwater management and support local ecology



ENVIRONMENT



► Improve access to and create new resilient open spaces along the creek and bay shorelines to provide much needed recreational space for the surrounding neighborhoods



ENVIRONMENT











A HEALTHY ENVIRONMENT FOR RESIDENTS, WORKERS AND ECOLOGIES





ENVIRONMENT


DRAFT GOALS SOUTHERN WATERFRONT















► Adapt flood-prone areas that currently support existing jobs, small businesses and local artists



ECONOMY



Support local, blue collar industrial jobs



DRAFT GOALS SOUTHERN WATERFRONT

ECONOMY



► Use the planning process of this project as an opportunity to train and mentor individuals in the fields of design, planning and engineering



ECONOMY



▶ Maintain and increase of women- and minority-owned businesses, community benefit organizations, worship centers, and arts and culture organizations



DRAFT GOALS SOUTHERN

ECONOMY











ECONOMY

DRAFT GOALS SOUTHERN WATERFRONT



DRAFT GOALS SOUTHERN WATERFRONT

ECONOMY

