

COMMUNITY MEETING #2 OVERVIEW

EVENT DETAILS

Timing: Thursday, January 30, 2020

from 6 to 7:30 PM

Location: Southeast Community

Facility

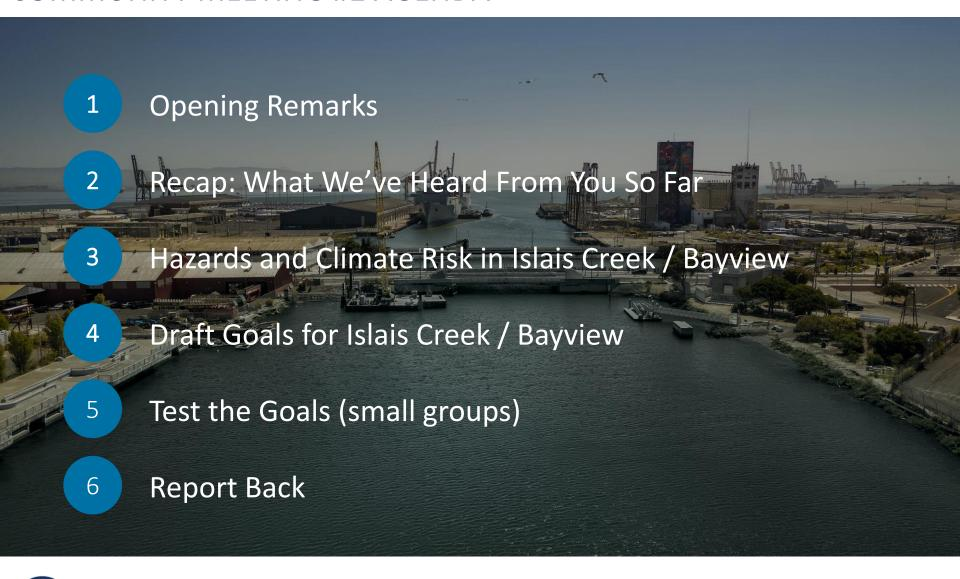
Presentations:

- Summary of resilience in the Islais Creek / Bayview community, including an overview of the risks and key community assets with Randy Quezada, Port of San Francisco
- Review of community engagement and community priorities shared thus far and an introduction to the draft southern waterfront goals with Robin Abad, San Francisco Planning





COMMUNITY MEETING #2 AGENDA





MEETING ATTENDANCE





MEETING MATERIALS

MEETING MATERIALS

Follow the links below to view the meeting presentations and other materials:

- <u>sfportresilience.com/B</u> <u>ayview-Resilience</u>
- Community Meeting <u>Presentation</u>
- Additional meeting materials at <u>sfportresilience.com/re</u> <u>silience-library</u>





DRAFT SOUTHERN WATERFRONT GOALS





DRAFT SOUTHERN WATERFRONT GOALS





DRAFT SOUTHERN WATERFRONT GOALS



ENGAGEMENT ACTIVITY OVERVIEW







WHICH OBJECTIVES DO WE PRIORITIZE IN EACH PHASE? HOW DO WE BALANCE ALL THE GOALS OVER TIME?























SOUTHERN WATERFRONT GOALS

- After the presentations, attendees joined Waterfront Resilience Program staff at seven tables to review and update the draft goals.
- Attendees were instructed to do the following:
 - Part 1: Review draft southern waterfront goals and provide feedback
 - **Part 2**: Arrange goals along timeline
- All the feedback on the goals and the goals arranged in the timeline are included in the following slides.
- Comments are shared unedited to the best of the team's ability.



OVERVIEW OF FEEDBACK ON DRAFT GOALS

Local Residents, Workers, and Industries

DRAFT GOALS	COMMUNITY FEEDBACK
VISION: A vision for Islais Creek that adapts to flood risks while ensuring healthy and resilient communities	 Overwhelming support for vision statement Yosemite Slough missing
COMMUNITY AND SOCIAL EQUITY A socially and environmentally resilient neighborhood	 Follow-through with promises No more environment risks Don't underemphasize African American culture community Making sure people can stay here Add in school, education, churches, landmarks, and other attractions
GOVERNANCE Authentic and Transparent Public Engagement During and Beyond the Planning Phase	 Improved accountability Intergenerational engagement More thorough and thoughtful engagement in the Bayview Awareness of community groups
TRANSPORTATION A Transportation System that is Resilient and Adaptable to Flood Risk	 Water transportation – Bayview ferry Evacuation Accessibility Water recreation More transpiration options needed
ENVIRONMENT A Healthy Environment for Residents, Workers, and Ecologies	 Environmental injustice in the Bayview Water quality / clean soil Nature based solutions Consider the watershed Improve recreation
ECONOMY A Sustainable Economy that Benefits	 Support all kinds of employment and internships, business ownerships, local contracts Support local businesses / get money to stay in the Bayview

Take the survey online to add additional ideas: https://sfplanning.org/project/islais

• Increase educational and training opportunities

· Activity along the waterfront

Job creation

TABLE #1: FEEDBACK ON DRAFT GOALS

DRAFT GOALS	COMMUNITY FEEDBACK
VISION: A vision for Islais Creek that adapts to flood risks while ensuring healthy and resilient communities	
COMMUNITY AND SOCIAL EQUITY A socially and environmentally resilient neighborhood	 More community building More opportunities for interaction, engagement/cross-cultural Trust Follow-through with promises More parking, fewer tickets, fewer fines
GOVERNANCE Authentic and Transparent Public Engagement During and Beyond the Planning Phase	Improved accountability
TRANSPORTATION A Transportation System that is Resilient and Adaptable to Flood Risk	 Youth being unfairly targeted on Muni Free Muni for youth Have better access for mobility
ENVIRONMENT A Healthy Environment for Residents, Workers, and Ecologies	 More awareness of what community groups are doing Support community groups Improved recreation, gym, pier, more classes/stewardship opportunities
ECONOMY A Sustainable Economy that Benefits Local Residents, Workers, and Industries	 Build infrastructure that is equitable Improve sewer / stormwater seems to address water quality concerns

TABLE #1: FEEDBACK ON GOAL PRIORITIZATION

COMMUNITY PRIORITIZATION

PLANNING

TIMEFRAME

STRENGTHEN Now - 2050	 Community and Social Equity: Develop equitable solutions with and for a wide variety of community members, including youth, seniors, families and people of color Environment: Prioritize nature-based solutions and green infrastructure to mitigate floods, improve stormwater management and support local ecology Governance: Engage with youth to build long-term understanding, capacity, and stewardship Governance: Identify and share individual histories and stories about Islais Creek to inform the Strategy Transportation: Create accessible transportation between the waterfront, the City and the region
ADAPT 2050 - 2100	 Economy: Adapt flood-prone areas that currently support existing jobs, small businesses and local artists Transportation: Adapt key transportation facilities to flooding to maintain operations, service and connectivity
ENVISION 2100 - 2140	 Community and Social Equity: Adapt buildings, open spaces, and services for flooding that ensure safety and preparedness of the district and city in the case of a flood emergency Economy: Maintain and increase of women- and minority-owned businesses, community benefit organizations, worship centers, and arts and culture organizations Environment: Improve access to and create new resilient open spaces along the creek and bay shorelines to provide much needed recreational space for the surrounding neighborhoods Environment: Identify solutions and strategies that benefit the entire Islais Creek watershed Governance: Build a long-lasting basis of support with a transparent, authentic engagement process Transportation: Improve pedestrian and bike connections to provide resilience during near-term periodic flood events.







WHICH OBJECTIVES DO WE PRIORITIZE IN EACH PHASE? HOW DO WE BALANCE ALL THE GOALS OVER TIME?







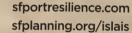
















TABLE #2: FEEDBACK ON DRAFT GOALS

DRAFT GOALS	COMMUNITY FEEDBACK
VISION: A vision for Islais Creek that adapts to flood risks while ensuring healthy and resilient communities	Participants support vision statement
COMMUNITY AND SOCIAL EQUITY A socially and environmentally resilient neighborhood	 Participants support with modifications Vague? Flexibility is a good thing No more environment risks/share responsibility
GOVERNANCE Authentic and Transparent Public Engagement During and Beyond the Planning Phase	 Participants support with modifications – final goal of engaging youth crossed out Transfer of knowledge from generation / people moving out / moving in Integrating industries Engage with older generations
TRANSPORTATION A Transportation System that is Resilient and Adaptable to Flood Risk	 Participants support with modifications – suggestion to combine two transportation goals Finding a balance of what can be flooded / what needs to remain dry Coordination with Caltrain efforts
ENVIRONMENT A Healthy Environment for Residents, Workers, and Ecologies	 Participants support with modifications Convert some areas that can be flooded Address toxins, environmental equity!
ECONOMY A Sustainable Economy that Benefits Local Residents, Workers, and Industries	 Participants support with modifications Integrating industries Relocate instead of adapting Land should be protected to keep local business and jobs in place

TABLE #2: FEEDBACK ON GOAL PRIORITIZATION

PLANNING TIMEFRAME	COMMUNITY PRIORITIZATION
STRENGTHEN Now - 2050	 Economy: Adapt flood-prone areas that currently support existing jobs, small businesses and local artists Economy: Support local, blue collar industrial jobs Economy: Use the planning process of this project as an opportunity to train and mentor individuals in the fields of design, planning and engineering Environment: Identify solutions and strategies that benefit the entire Islais Creek watershed Governance: Build a long-lasting basis of support with a transparent, authentic engagement process NEW TRANSPORTATION GOAL: Transportation, infrastructure, and connectivity with the city
ADAPT 2050 - 2100	Incomplete
ENVISION 2100 - 2140	Incomplete








WHICH OBJECTIVES DO WE PRIORITIZE IN EACH PHASE? HOW DOWE BALANCE ALL THE GOALS OVER TIME?



TABLE NUMBER:

Wic

2-two



sfportresilience.com sfplanning.org/islais



Planning











TABLE #3: FEEDBACK ON DRAFT GOALS

DRAFT GOALS	COMMUNITY FEEDBACK
VISION: A vision for Islais Creek that adapts to flood risks while ensuring healthy and resilient communities	
COMMUNITY AND SOCIAL EQUITY A socially and environmentally resilient neighborhood	 Participants support with modifications – final goal crossed out Neighborhood serving critical amenities Reword goals to better capture buckets Natural solutions / wetlands
GOVERNANCE Authentic and Transparent Public Engagement During and Beyond the Planning Phase	First, second, and fourth goals crossed out
TRANSPORTATION A Transportation System that is Resilient and Adaptable to Flood Risk	 Participants support with modifications Water transit / boating / recreation Ferry terminal
ENVIRONMENT A Healthy Environment for Residents, Workers, and Ecologies	 Participants support with modifications Water sports Stable nature-based solutions Understand stability of soil and design, study of geology Understand pollutants and clean it up Protect flora / fauna / birds Possible to eat fish
ECONOMY A Sustainable Economy that Benefits Local Residents, Workers, and Industries	 Participants support with modifications Train local community now to be part of the solution (young, 55+) Support all kinds of employment and internships, ownerships, local contracts Encourage maritime businesses and waterfront restaurants Offer key CCSF classes in the Bayview Sewers and sewage treatment plant

TABLE #3: FEEDBACK ON GOAL PRIORITIZATION

COMMUNITY PRIORITIZATION

PLANNING TIMEFRAME

STRENGTHEN Now - 2050	 Economy: Use the planning process of this project as an opportunity to train and mentor individuals in the fields of design, planning and engineering – modified to include clean storm drains Economy: Support local jobs – modified to be all jobs Governance: Build a long-lasting basis of support with a transparent, authentic engagement process NEW COMMUNITY AND SOCIAL EQUITY GOAL: Safe is #1, stable environment NEW COMMUNITY AND SOCIAL EQUITY GOAL: Keep our waterfront special, economic benefit NEW TRANSPORTATION GOAL: Water access boats / ports
ADAPT 2050 - 2100	 Community and Social Equity: Adapt buildings, open spaces, and services for flooding that ensure safety and preparedness of the district and city in the case of a flood emergency – modified to include cost assessment for future improvement NEW ECONOMY GOAL: Education
ENVISION 2100 - 2140	 Community and Social Equity: Encourage neighborhood vitality, character, and diversity with more mixed-income housing – modified to include protect all area from sea level rise Community and Social Equity: Develop equitable solutions with and for a wide variety of community members, including youth, seniors, families and people of color – modified to include use funds for relocation rather than staying in place > managed retreat Environment: Identify solutions and strategies that benefit the entire Islais Creek watershed – modified to include dam at the Golden Gate Environment: Prioritize nature-based solutions and green infrastructure to mitigate floods, improve stormwater management and support local ecology – modified to include future should look more like the past








WHICH OBJECTIVES DO WE PRIORITIZE IN EACH PHASE? HOW DO WE BALANCE ALL THE GOALS OVER TIME?



3-three





sfportresilience.com sfplanning.org/islais















TABLE #4: FEEDBACK ON DRAFT GOALS

DRAFT GOALS	COMMUNITY FEEDBACK
VISION: A vision for Islais Creek that adapts to flood risks while ensuring healthy and resilient communities	Three participants support and one additional supports with modifications
COMMUNITY AND SOCIAL EQUITY A socially and environmentally resilient neighborhood	 One participant supports and three additional support with modifications Add in school, education, churches, and landmarks
GOVERNANCE Authentic and Transparent Public Engagement During and Beyond the Planning Phase	 Three participants support Not sure "governance" is the right term
TRANSPORTATION A Transportation System that is Resilient and Adaptable to Flood Risk	 Updated to "A Transportation System that is Resilient, Accessible and Adaptable to Flood Risk in Times of Emergency" Only one way out – the systems needs protection Evacuation Reference to bridges and their importance Evacuation by water Accessibility to get out
ENVIRONMENT A Healthy Environment for Residents, Workers, and Ecologies	 Water quality / Is water quality tested? Improve Everything must have multi-purpose Is it possible to have nature-based solutions? Robust plan around building on landfill Consider the watershed
ECONOMY A Sustainable Economy that Benefits Local Residents, Workers, and Industries	 Property and business ownership locally Business entrepreneurship training program Community land trust so can buy land Education component in high school, elementary school Training program for future workers, emergency

TABLE #4: FEEDBACK ON GOAL PRIORITIZATION

INDEE 114. I LEDDINCK ON GOMET MOMITIZATION	
PLANNING TIMEFRAME	COMMUNITY PRIORITIZATION
	Really hard to prioritize over the time frames as represented – many need to start now. The overarching goals are at Envision.
STRENGTHEN Now - 2050	 Environment: Prioritize nature-based solutions and green infrastructure to mitigate floods, improve stormwater management and support local ecology Economy: Support local, blue collar industrial jobs Economy: Adapt flood-prone areas that currently support existing jobs, small businesses and local artists Governance: Build a long-lasting basis of support with a transparent, authentic engagement process Transportation: Improve pedestrian and bike connections to provide resilience during near term periodic flood events. Transportation: Adapt key transportation facilities to flooding to maintain operations, service and connectivity
ADAPT 2050 - 2100	 Community and Social Equity: Adapt buildings, open spaces, and services for flooding that ensure safety and preparedness of the district and city in the case of a flood emergency Community and Social Equity: Develop equitable solutions with and for a wide variety of community members, including youth, seniors, families and people of color Governance: Engage with youth to build long-term understanding, capacity, and stewardship
ENVISION 2100 - 2140	1. NEW ENVIRONMENT GOAL: A healthy environment for workers and ecologies





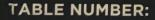


WHICH OBJECTIVES DO WE PRIORITIZE IN EACH PHASE? HOW DO WE BALANCE ALL THE GOALS OVER TIME?











sfportresilience.com sfplanning.org/islais















TABLE #5: FEEDBACK ON DRAFT GOALS

DRAFT GOALS	COMMUNITY FEEDBACK
VISION: A vision for Islais Creek that adapts to flood risks while ensuring healthy and resilient communities	Four participants support vision statement
COMMUNITY AND SOCIAL EQUITY A socially and environmentally resilient neighborhood	 Four participants support with modifications Add in attractions Cross cultural engagement
GOVERNANCE Authentic and Transparent Public Engagement During and Beyond the Planning Phase	 Four participants support with modifications Whatever is talked about is followed through
TRANSPORTATION A Transportation System that is Resilient and Adaptable to Flood Risk	 Four participants support with modifications Bay depends on this area of transport More transportation options In a flood event, people can't protect critical infrastructure
ENVIRONMENT A Healthy Environment for Residents, Workers, and Ecologies	Four participants support
ECONOMY A Sustainable Economy that Benefits Local Residents, Workers, and Industries	 Four participants support with modifications Job creations happening more More affordable Prioritize jobs

TABLE #5: FEEDBACK ON GOAL PRIORITIZATION

PLANNING
TIMEFRAME

ADAPT

2050 - 2100

ENVISION

2100 - 2140

COMMUNITY PRIORITIZATION

Prioritize transportation and economy – others to follow
1 Governance: Ruild a long-lasting basis of support with

STRENGTHEN Now - 2050

4. Transportation: Adapt key transportation facilities to flooding to maintain operations, service and connectivity

centers, and arts and culture organizations design, planning and engineering

housing

management and support local ecology

much needed recreational space for the surrounding neighborhoods 6. Transportation: Improve pedestrian and bike connections to provide resilience during near term periodic flood events.

Governance: Build a long-lasting basis of support with a transparent, authentic engagement process 2. Governance: Engage with youth to build long-term understanding, capacity, and stewardship 3. Governance: Identify and share individual histories and stories about Islais Creek to inform the Strategy

5. Transportation: Improve connectivity between Bayview and other neighborhoods **6.** Transportation: Create accessible transportation between the waterfront, the City and the region

1. Community and Social Equity: Adapt buildings, open spaces, and services for flooding that ensure safety and

preparedness of the district and city in the case of a flood emergency

2. Economy: Adapt flood-prone areas that currently support existing jobs, small businesses and local artists

3. Economy: Support local, blue collar industrial jobs

4. Economy: Maintain and increase of women- and minority-owned businesses, community benefit organizations, worship 5. Economy: Use the planning process of this project as an opportunity to train and mentor individuals in the fields of

6. Governance: Acknowledge the significance of the newly designated African American Cultural District at Bayview Hunters Point, and other cultural groups, as central to developing future visions 1. Community and Social Equity: Encourage neighborhood vitality, character, and diversity with more mixed-income

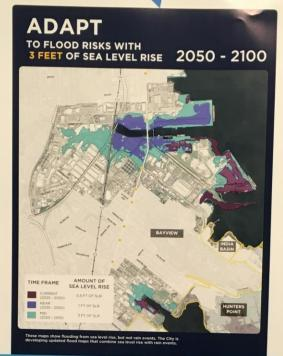
2. Community and Social Equity: Develop equitable solutions with and for a wide variety of community members, including youth, seniors, families and people of color

3. Environment: Identify solutions and strategies that benefit the entire Islais Creek watershed

4. Environment: Prioritize nature-based solutions and green infrastructure to mitigate floods, improve stormwater

5. Environment: Improve access to and create new resilient open spaces along the creek and bay shorelines to provide







WHICH OBJECTIVES DO WE PRIORITIZE IN EACH PHASE? HOW DO WE BALANCE ALL THE GOALS OVER TIME?



TABLE NUMBER:

5-five





sfportresilience.com sfplanning.org/islais















TABLE #6: FEEDBACK ON DRAFT GOALS

DRAFT GOALS	COMMUNITY FEEDBACK
VISION: A vision for Islais Creek that adapts to flood risks while ensuring healthy and resilient communities	Four participants support the vision statement
COMMUNITY AND SOCIAL EQUITY A socially and environmentally resilient neighborhood	 Four participants support with modifications More emphasis on people of color Don't underemphasize African American culture / A.A. Cultural District Making sure people can stay here Leaves out homeless
GOVERNANCE Authentic and Transparent Public Engagement During and Beyond the Planning Phase	 Four participants support with modifications Engage students now in schools Institution / university projects on art
TRANSPORTATION A Transportation System that is Resilient and Adaptable to Flood Risk	 Four participants support with modifications Ferry Terminal in Bayview Connections to the airport
ENVIRONMENT A Healthy Environment for Residents, Workers, and Ecologies	Four participants support with modifications • Clean water
ECONOMY A Sustainable Economy that Benefits Local Residents, Workers, and Industries	 Four participants support with modifications Waterfront promenade like 3rd Street in Santa Monica Activity near water, not just nature A mall like café international Cultural center / 24/7 cultural space / Artistic expression space Solar energy
Additional?	 Overall liked them but empathize equity and economy Emphasize African American cultural district and look for opportunities to strengthen it through art-focused institutions of high learning and cultural spaces Transportation – look at the water for resilient transportation

TABLE #6: FEEDBACK ON GOAL PRIORITIZATION

PLANNING	COMMUNITY
TIMEFRAME	

STRENGTHEN

PRIORITIZATION

Now - 2050 design, planning and engineering 2. Economy: Maintain and increase of women- and minority-owned businesses, community benefit organizations, worship centers, and arts and culture organizations 3. Environment: Prioritize nature-based solutions and green infrastructure to mitigate floods, improve stormwater management and support local ecology 4. Governance: Acknowledge the significance of the newly designated African American Cultural District at Bayview Hunters Point, and other cultural groups, as central to developing future visions 5. Governance: Engage with youth to build long-term understanding, capacity, and stewardship 6. Transportation: Create accessible transportation between the waterfront, the City and the region 7. NEW ECONOMY GOAL: Focus on connecting to the African American Cultural District and arts – and new uses like a university that provides opportunities to neighborhood

1. Economy: Use the planning process of this project as an opportunity to train and mentor individuals in the fields of

ADAPT 1. Community and Social Equity: Encourage neighborhood vitality, character, and diversity with more mixed-income 2050 - 2100 housing 2. Community and Social Equity: Adapt buildings, open spaces, and services for flooding that ensure safety and

ENVISION

2100 - 2140

preparedness of the district and city in the case of a flood emergency 3. Economy: Adapt flood-prone areas that currently support existing jobs, small businesses and local artists

4. Environment: Improve access to and create new resilient open spaces along the creek and bay shorelines to provide much needed recreational space for the surrounding neighborhoods

5. Governance: Build a long-lasting basis of support with a transparent, authentic engagement process 6. Transportation: Improve pedestrian and bike connections to provide resilience during near term periodic flood events

1. Community and Social Equity: Develop equitable solutions with and for a wide variety of community members, including youth, seniors, families and people of color

2. Economy: Support local, blue collar industrial jobs

3. Environment: Identify solutions and strategies that benefit the entire Islais Creek watershed

Governance: Identify and share individual histories and stories about Islais Creek to inform the Strategy

5. Transportation: Improve connectivity between Bayview and other neighborhood

6. Transportation: Adapt key transportation facilities to flooding to maintain operations, service and connectivity







WHICH OBJECTIVES DO WE PRIORITIZE IN EACH PHASE? HOW DO WE BALANCE ALL THE GOALS OVER TIME?



TABLE NUMBER: 6- SIX





sfportresilience.com sfplanning.org/islais















TABLE #7: FEEDBACK ON DRAFT GOALS		
DRAFT GOALS	COMMUNITY FEEDBACK	
VISION: A vision for Islais Creek that adapts to flood risks while ensuring healthy and resilient communities	Yosemite Slough missing	
COMMUNITY AND SOCIAL EQUITY A socially and environmentally resilient neighborhood	 Family, small equity states city program, buy property Consideration for emergency service workers Not enough in the low-income development, 50/50 ideal 	

neighborhood

GOVERNANCE Authentic and Transparent Public Engagement During and Beyond the

Planning Phase TRANSPORTATION

A Transportation System that is Resilient and Adaptable to Flood Risk **ENVIRONMENT**

A Healthy Environment for Residents, Workers, and Ecologies

Additional?

Family care Every two months **Hunters Point family**

Maritime transportation

Certificates of preference.

Rain gardens Trap the water

Wetland extension Cap over toxic soils Emphasize second goal of prioritizing nature-based solutions

Disaster preparedness proximity, medical supplies provided

Local residences and business employ and prepare

Daily outreach, know the neighborhood

City College tech programs Local industry, money stay in community

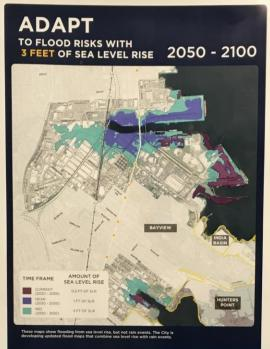
 Curriculum set up to push toward engineering Local people are the solution for preparedness

Part of the businesses **ECONOMY** A Sustainable Economy that Benefits Where has Black ownership gone? 1950-60/s shop on 3rd Street Local Residents, Workers, and Industries Opportunities that can support the American dream, stability

TABLE #3: FEEDBACK ON GOAL PRIORITIZATION

PLANNING TIMEFRAME	COMMUNITY PRIORITIZATION
STRENGTHEN Now - 2050	 Community and Social Equity: Adapt buildings, open spaces, and services for flooding that ensure safety and preparedness of the district and city in the case of a flood emergency Economy: Use the planning process of this project as an opportunity to train and mentor individuals in the fields of design, planning and engineering Economy: Maintain and increase of women- and minority-owned businesses, community benefit organizations, worship centers, and arts and culture organizations Environment: Prioritize nature-based solutions and green infrastructure to mitigate floods, improve stormwater management and support local ecology Governance: Build a long-lasting basis of support with a transparent, authentic engagement process NEW ECONOMY GOAL: Increase long-term employment opportunities for local residents
ADAPT 2050 - 2100	 Community and Social Equity: Develop equitable solutions with and for a wide variety of community members, including youth, seniors, families and people of color – modified to include engaging youth, come to the Bayview, doorto-door canvassing, rec center, seniors hold workshop, open forums etc. Economy: Support local, blue collar industrial jobs – modified to include have more accessible training, classes, internships to our Bayview residents Environment: Improve access to and create new resilient open spaces along the creek and bay shorelines to provide much needed recreational space for the surrounding neighborhoods Governance: Engage with youth to build long-term understanding, capacity, and stewardship NEW COMMUNITY AND SOCIAL EQUITY GOAL: Certificate of preference for local 94124 resident NEW ENVIRONMENT GOAL: Gas and the smell of sewer system, get rid of the smell
ENVISION 2100 - 2140	 Community and Social Equity: Encourage neighborhood vitality, character, and diversity with more mixed-income housing Economy: Adapt flood-prone areas that currently support existing jobs, small businesses and local artists Environment: Identify solutions and strategies that benefit the entire Islais Creek watershed Transportation: Improve pedestrian and bike connections to provide resilience during near-term periodic flood events Transportation: Create accessible transportation between the waterfront, the City and the region







WHICH OBJECTIVES DO WE PRIORITIZE IN EACH PHASE? HOW DO WE BALANCE ALL THE GOALS OVER TIME?




7-Seven

TABLE NUMBER:



sfplanning.org/islais



WE HOPE TO SEE YOU AT A FUTURE COMMUNITY MEETING!



