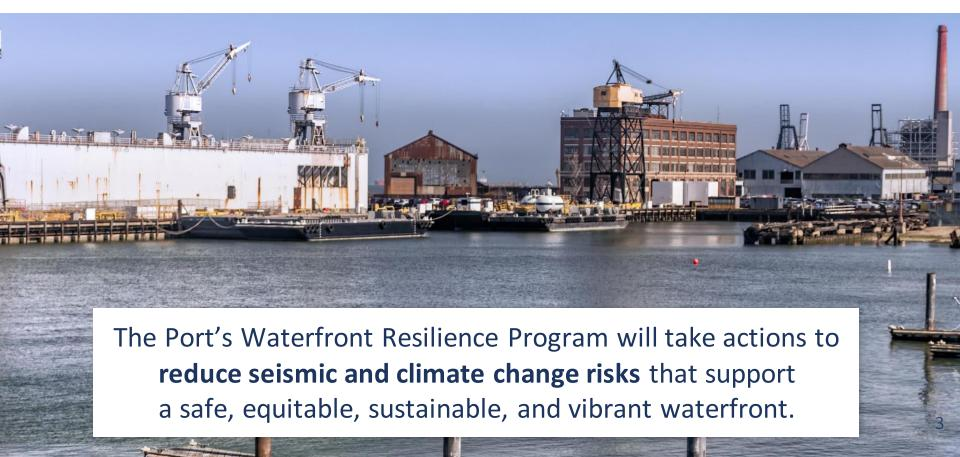




#### WATERFRONT RESILIENCE PROGRAM

**Goal Statement** 



#### WATERFRONT RESILIENCE PROGRAM DRAFT PRINCIPLES

Affirmed through Robust Community Engagement

- Prioritize life safety and emergency response
- Advance equity throughout the Waterfront Resilience Program, including through community and stakeholder engagement, planning, contracting, jobs and decision making
- Enhance and sustain economic and ecological opportunities









#### WATERFRONT RESILIENCE PROGRAM DRAFT PRINCIPLES CONTINUED

Affirmed through Robust Community Engagement

- Inspire an adaptable waterfront that:
  - Improves the health of the Bay
  - Ensures public access to the waterfront and historic places and an inviting waterfront for all
  - Protects and preserves historic and maritime resources
  - Provides opportunities for diverse families, businesses, and neighborhoods to thrive
- Lead a transparent, innovative, collaborative, and adaptive Resilience Program



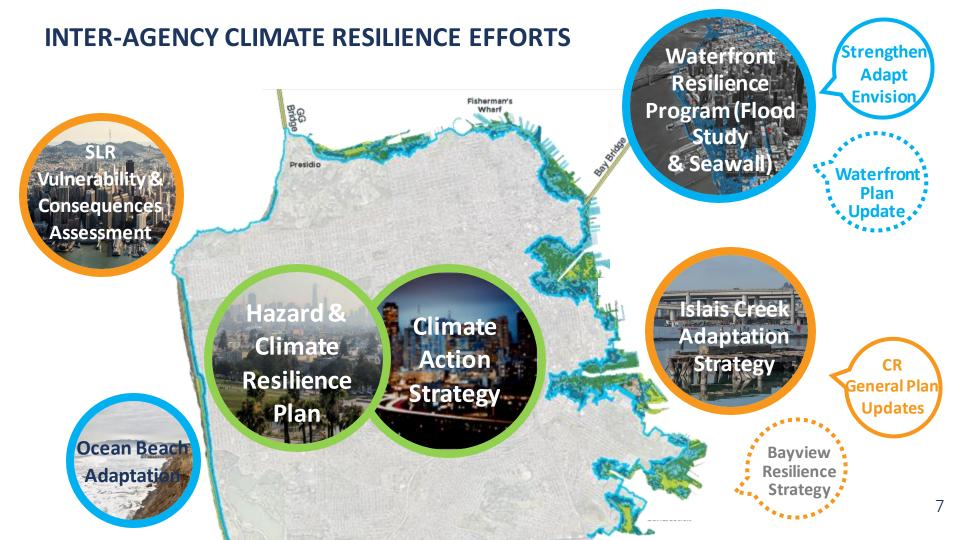






#### WATERFRONT RESILIENCE PROGRAM EFFORTS








# U.S. ARMY CORPS OF ENGINEERS (USACE) FLOOD RESILIENCY STUDY

Overview and Key Highlights



- Port is local sponsor of 5- to 6year study
- Flood risk assessment to identify near- mid- and longterm strategies to address shoreline and creek flooding and sea level rise
- Robust community and stakeh older input
- If the Federal government partners with the Port on a project, they will contribute 65% of its cost



#### STUDY WIDE ASSETS AT RISK

U.S. Army Corps of Engineers Flood Resilience Study



#### At Risk:

- 40 miles of roadway
- 25 miles of muni & cable car track
- 11,000 jobs
- 13,500 residents, 58% people of color
- Wastewater functions for 580,000 residents

# **NEAR-TERM FLOOD RISK IN MISSION CREEK / MISSION BAY**

U.S. Army Corps of Engineers Flood Resiliency Study

Assets with current and nearterm flood risk include:

- Houseboats
- Channel & Mariposa Pump Stations
- Caltrain & Third Street Light Rail
- SFPD Public Safety Building
  - Kayak Launch





# MID- TO LONG-TERM FLOOD RISK IN MISSION CREEK / MISSION BAY

U.S. Army Corps of Engineers Flood Resiliency Study

Mid-to long-term flood risk includes:

- Third Street Bridge
- San Francisco Giants Ballpark
- UCSF Mission Bay
- Pier 70





#### FEEDBACK FROM "ASSET MAPPING" EXERCISE

# Mission Creek / Mission Bay Feedback



- Waterfront and Views
- Habitat
- Ballpark
- Commercial Districts
- Maritime
- Transportation
- Housing and Multi-Use Developments



- Mission Bay Hospital (UCSF)
- Utilities and Treatment Systems
- Maritime
- Transit
- Evacuation and Emergency Response, including Police Facilities



- Mission Bay Hospital (UCSF)
- Transportation
   Network
- Utilities/TreatmentSystems/PumpStation
- Saltwater Inundation and Ecological Concerns
- Housing
- Evacuation/ Emergency Response



# **LET'S PAUSE FOR Q&A**

We Want to Hear from You



 What assets are we missing for Mission Creek and Mission Bay?



# SOUTHERN WATERFRONT SEISMIC VULNERABILITY ASSESSMENT

Overview and Key Highlights

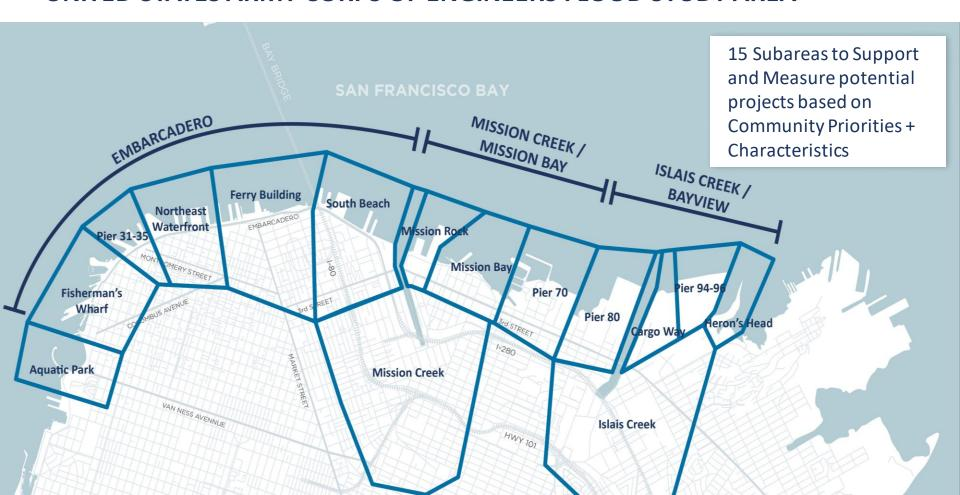


- Focus: Earthquakes
- Implementation:
   Short, Medium, and Long-Term
- Lead Agency: Port of San Francisco





#### UNITED STATES ARMY CORPS OF ENGINEERS FLOOD STUDY AREA



# LET'S TAKE A QUICK POLL

#### What Matter's Most to You?

- Design Life and Risk Reduced How long a project will provide risk reduction before requiring replacement? How much of the risk is being reduced and for how long?
- Cost How much will a project cost? How does this compare with the design life?
- **Multiple functions** Does the project provide multiple benefits? Public open space and flood risk reduction? Transportation improvements and risk reduction?



# **HOW CAN WE REDUCE FLOOD RISK?**

#### Measures to Reduce Flood

and Policy Seawalls Levees **Raised Marine** Tide Gates **Structures Floodwalls Breakwaters Building Deployables Adaptations** Ecological **Ecological Marine Ecological** Aquatic **Ecological** Shorelines Structures **Features** Habitat



#### **HOW WILL WE DECIDE HOW TO REDUCE THE RISK?**

For Each of the 15 Subareas We Have Identified:



- Community, city, and Port priorities and characteristics
- Critical assets and facilities
- Shoreline conditions and character
- Feasible ways to reduce seismic and current and future flood risk



#### **HOW WILL WE DECIDE HOW TO REDUCE THE RISK?**

# Focused Array Themes













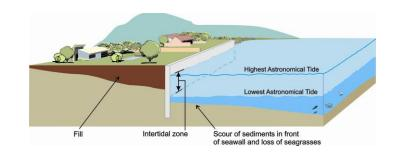


#### **HOW WILL WE DECIDE HOW TO REDUCE THE RISK?**

Process for Developing Alternatives and Strategies

Build upon community, City and Port priorities

Understand existing and future conditions and characteristics



 Use repetition or multiple iterations to test out measures and strategies and obtain input

Understand the above by ensuring everyone is at the table





#### FEEDBACK ON GEOGRAPHIC PROGRAM GOALS

Mission Creek / Mission Bay Feedback







- Reached 27,000+ people on Facebook and Twitter
- Received 125 survey responses
- Maintaining and expanding open spaces
- Protecting all housing types (i.e. houseboats and apartments) and prioritizing low-income housing
- Not imposing costs of expensive adaptations on homeowners
- Prioritizing safety and preparedness of district
- Supporting small and locally owned businesses



#### FEEDBACK ON GEOGRAPHIC PROGRAM GOALS CONT.

Mission Creek / Mission Bay Feedback







- Acknowledging, prioritizing, and protecting vulnerable populations to address social equity
- Adding specificity on how goals will be prioritized (i.e. preserving open spaces vs. adding homes)
- Restoring the shoreline with indigenous plants
- Continuing engagement along the Port's entire 7.5-mile jurisdiction, including reaching youth
- Including accountability as part of governance and coordination with City agencies



#### HOW THIS ENGAGEMENT EFFORT INFORMED THE WRP

# Community Input Helped Refine WRP

Community feedback affirmed focus on life safety & emergency response and offered ideas for evolving how we understand "inspiring an adaptable waterfront":

- Connecting
- Accessible
- Supporting jobs, housing, seniors & youth

2

Community feedback affirmed the Port goals and encouraged:

- Transparency
- Accountability
- Engagement
- Prioritize assets most loved by the community and most important to the city
- Select projects that responsibly use tax dollars

3

Community feedback on evaluation criteria affirmed the Port's key focus on life safety and disaster response

- "Put people first"
- Assets and services most prioritized: housing, disaster recovery facilities, utilities, and businesses
- Key focus on transportation assets





#### EMBARCADERO SEAWALL PROGRAM

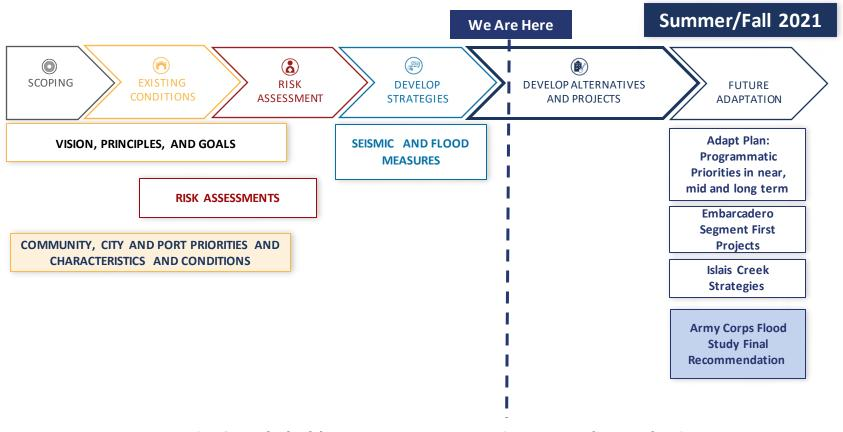
# **Program Overview**



- Project Area: Fisherman's Wharf to Mission Creek
- Timing: 2017 to 2021 project planning followed by implementation / construction
- Focus: Seismic and flood risk associated with the Embarcadero Seawall
- Funding: \$425 million
   General Obligation Bond
   passed in November 2018



#### WATERFRONT RESILIENCE PROGRAM STEPS





#### **JOB AND CAREER OPPORTUNITIES**

Coming Soon...



#### **Job Opportunities May Include:**

- Pile Drivers
- Welders
- Laborers
- Cement Masons
- Operating Engineers
- Carpenters
- Painters
- Office Engineers
- Schedulers and Document Controls
- Construction Administrative



#### **SMALL & LOCAL BUSINESS CONTRACT OPPORTUNITIES**

Coming Soon...



# **Upcoming Contracts May Include:**

#### **Professional Services:**

- Engineering
- Design
- Environmental
- Planning

#### Construction

- Demolition
- Excavation
- Pavement and sidewalk removal
- Electrical



#### **UPCOMING COMMUNITY ENGAGEMENT**

Engagement Planned for Early 2021



- Meetings co-hosted with communitybased organizations in Islais Creek / Bayview and Mission Creek / Mission Bay
- Ongoing digital engagement, including feedback on waterfront-wide measures and Waterfront Resilience Story Maps
- Ongoing tenant engagement
- Youth engagement with youth-serving organizations that serve citywide youth



# **UPCOMING COMMUNITY ENGAGEMENT**

Join Us for Virtual Office Hours



Tuesday, February 9, 12:00-1:00 PM

Wednesday, February 24, 5:00-6:00 PM



# FLOOD STUDY FIRST DRAFT OF ALTERNATIVES

Physical Measures Applied to the Central Waterfront



# Mission Bay identified measures include:

- Levee with banks to reduce erosion
- Raised pathway / Raised features
- Native, Vegetated Terraces

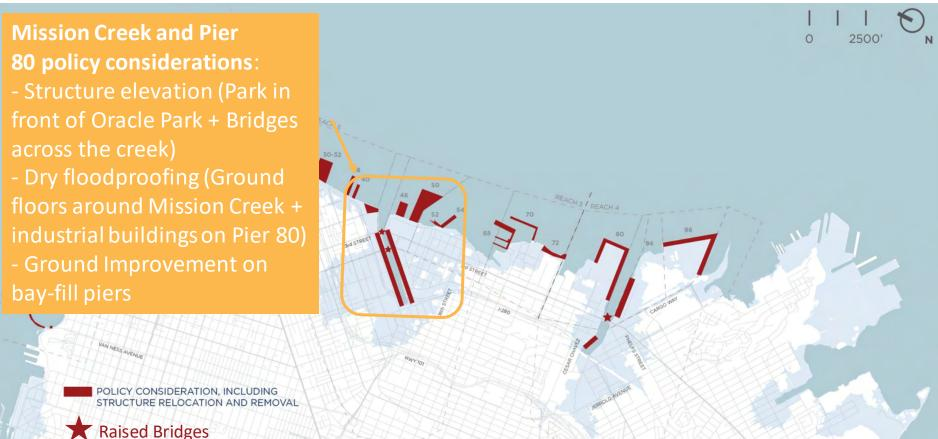


BREAKWATERS - EVALUATION IN
FUTURE DESIGN PHASES

# FLOOD STUDY FIRST DRAFT OF ALTERNATIVES

Non-Structural Measures Applied to the Central Waterfront

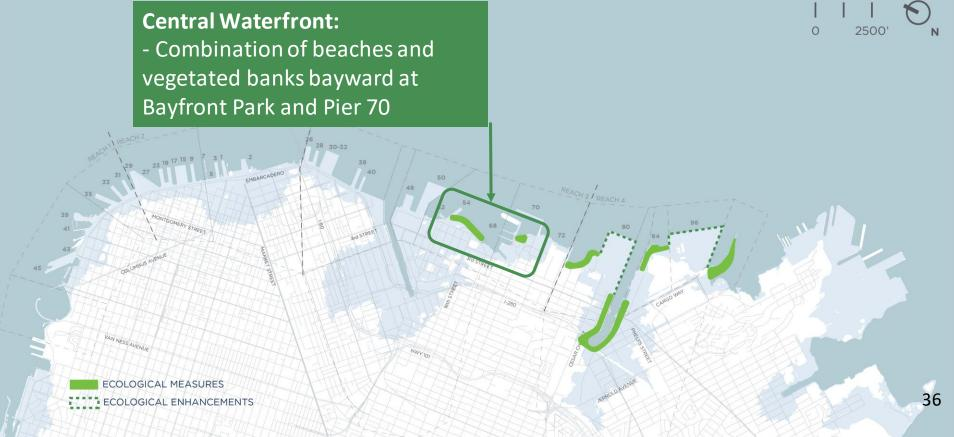




# FLOOD STUDY FIRST DRAFT OF ALTERNATIVES














#### WATERFRONT RESILIENCE PROGRAM

**Goal Statement** 



#### WATERFRONT RESILIENCE PROGRAM DRAFT PRINCIPLES

Affirmed through Robust Community Engagement

- Prioritize life safety and emergency response
- Advance equity throughout the Waterfront Resilience Program, including through community and stakeholder engagement, planning, contracting, jobs and decision making
- Enhance and sustain economic and ecological opportunities









#### WATERFRONT RESILIENCE PROGRAM DRAFT PRINCIPLES CONTINUED

Affirmed through Robust Community Engagement

- Inspire an adaptable waterfront that:
  - Improves the health of the Bay
  - Ensures public access to the waterfront and historic places and an inviting waterfront for all
  - Protects and preserves historic and maritime resources
  - Provides opportunities for diverse families, businesses, and neighborhoods to thrive
- Lead a transparent, innovative, collaborative, and adaptive Resilience Program










#### WATERFRONT RESILIENCE PROGRAM EFFORTS







# U.S. ARMY CORPS OF ENGINEERS (USACE) FLOOD RESILIENCY STUDY

Overview and Key Highlights



- Port is local sponsor of 5- to 6year study
- Flood risk assessment to identify near- mid- and longterm strategies to address shoreline and creek flooding and sea level rise
- Robust community and stakeholder input
- If the Federal government partners with the Port on a project, they will contribute 65% of its cost



#### STUDY WIDE ASSETS AT RISK

U.S. Army Corps of Engineers Flood Resiliency Study



#### At Risk:

- 40 miles of roadway
- 25 miles of Muni & cable car track
- 11,000 jobs
- 13,500 residents, 58% people of color
- Wastewater functions for 580,000 residents

# **NEAR-TERM FLOOD RISK IN MISSION CREEK / MISSION BAY**

U.S. Army Corps of Engineers Flood Resiliency Study

Assets with current and nearterm flood risk include:

- Houseboats
- Channel & Mariposa Pump Stations
- Caltrain & Third Street Light Rail
- SFPD Public Safety Building
  - Kayak Launch





# MID- TO LONG-TERM FLOOD RISK IN MISSION CREEK / MISSION BAY

U.S. Army Corps of Engineers Flood Resiliency Study

Mid-to long-term flood risk includes:

- Third Street Bridge
- San Francisco Giants Ballpark
- UCSF Mission Bay
- Pier 70





#### FEEDBACK FROM "ASSET MAPPING" EXERCISE

# Mission Creek / Mission Bay Feedback



- Waterfront and Views
- Habitat
- Ballpark
- Commercial Districts
- Maritime
- Transportation
- Housing and Multi-Use Developments

What people love about the waterfront



- Mission Bay Hospital (UCSF)
- Utilities and Treatment Systems
- Maritime
- Transit
- Evacuation and Emergency Response, including Police Facilities



- Mission Bay Hospital (UCSF)
- Transportation
   Network
- Utilities/TreatmentSystems/PumpStation
- Saltwater Inundation and Ecological Concerns
- Housing
- Evacuation/ Emergency Response



Asset

Assets important to the City

Concerns during a disaster

#### SOUTHERN WATERFRONT SEISMIC VULNERABILITY ASSESSMENT

Overview and Key Highlights

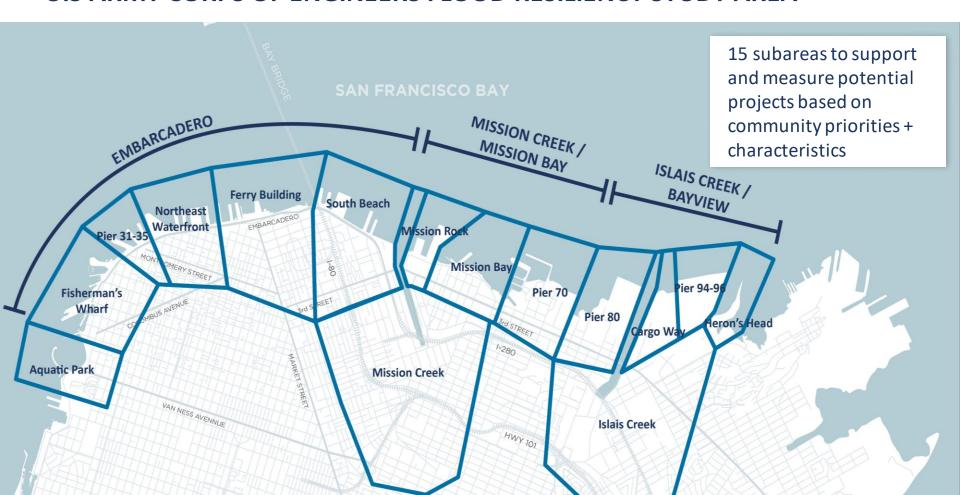


- Focus: All hazards, broad resilience (Equity, Environment, Economy)
- Implementation: Short, Medium, and Long-Term
- Lead Agency: Port of San Francisco





# **U.S ARMY CORPS OF ENGINEERS FLOOD RESILIENCY STUDY AREA**



## **HOW CAN WE REDUCE FLOOD RISK?**


#### Measures to Reduce Flood

and Policy Seawalls Levees **Raised Marine** Tide Gates **Structures Floodwalls Breakwaters Building Deployables Adaptations** Ecological **Ecological Marine Ecological** Aquatic **Ecological** Shorelines Structures **Features** Habitat



#### **HOW WILL WE DECIDE HOW TO REDUCE THE RISK?**

For Each of the 15 Subareas We Have Identified:



- Community, City, and Port priorities and characteristics
- Critical assets and facilities
- Shoreline conditions and character
- Feasible ways to reduce seismic and current and future flood risk




#### **HOW WILL WE DECIDE HOW TO REDUCE THE RISK?**

# Focused Array Themes













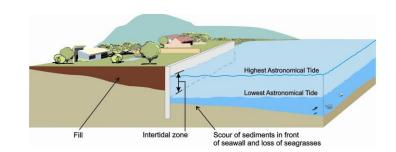


#### **HOW WILL WE DECIDE HOW TO REDUCE THE RISK?**

Process for Developing Alternatives and Strategies

Build upon community, City and Port priorities

Understand existing and future conditions and characteristics



 Use repetition or multiple iterations to test out measures and strategies and obtain input


Understand the above by ensuring everyone is at the table





#### FEEDBACK ON GEOGRAPHIC PROGRAM GOALS

Mission Creek / Mission Bay Feedback







- Reached 27,000+ people on Facebook and Twitter; received 125 survey responses spring-summer 2020
- Maintaining or increasing maritime access as a long-term priority
- Maintaining and expanding open spaces
- Protecting all housing types (i.e. houseboats and apartments) and prioritizing low-income housing
- **Not imposing costs** of expensive adaptations on homeowners
- Prioritizing safety and preparedness of district
- Supporting small and locally owned businesses



#### FEEDBACK ON GEOGRAPHIC PROGRAM GOALS CONT.

Mission Creek / Mission Bay Feedback







- Acknowledging, prioritizing, and protecting vulnerable populations to address social equity
- Adding specificity on how goals will be **prioritized** (i.e. preserving open spaces vs. adding homes)
- Restoring the shoreline with indigenous plants
- Continuing engagement along the Port's entire 7.5-mile jurisdiction, including reaching youth
- Including accountability as part of governance and coordination with City agencies



#### HOW THIS ENGAGEMENT EFFORT INFORMED THE WRP

# Community Input Helped Refine WRP

Community feedback affirmed focus on life safety & emergency response and offered ideas for evolving how we understand "inspiring an adaptable waterfront":

- Connecting
- Accessible
- Supporting jobs, housing, seniors & youth

2

Community feedback affirmed the Port goals and encouraged:

- Transparency
- Accountability
- Engagement
- Prioritize assets most loved by the community and most important to the city
- Select projects that responsibly use tax dollars

3

Community feedback on evaluation criteria affirmed the Port's key focus on life safety and disaster response

- "Put people first"
- Assets and services most prioritized: housing, disaster recovery facilities, utilities, and businesses
- Key focus on transportation assets





#### EMBARCADERO SEAWALL PROGRAM

# **Program Overview**



- Project Area: Fisherman's Wharf to Mission Creek
- Timing: 2017 to 2021 project planning followed by implementation / construction
- Focus: Seismic and flood risk associated with the Embarcadero Seawall
- Funding: \$425 million
   General Obligation Bond
   passed in November 2018



#### WATERFRONT RESILIENCE PROGRAM STEPS



#### **JOB AND CAREER OPPORTUNITIES**

Coming Soon...



#### **Job Opportunities May Include:**

- Pile Drivers
- Welders
- Laborers
- Cement Masons
- Operating Engineers
- Carpenters
- Painters
- Office Engineers
- Schedulers and Document Controls
- Construction Administrative



#### **SMALL & LOCAL BUSINESS CONTRACT OPPORTUNITIES**

Coming Soon...



# **Upcoming Contracts May Include:**

#### **Professional Services:**

- Engineering
- Design
- Environmental
- Planning

#### Construction

- Demolition
- Excavation
- Pavement and sidewalk removal
- Electrical



#### **UPCOMING COMMUNITY ENGAGEMENT**

Engagement Planned for Early 2021



- Meetings co-hosted with communitybased organizations in Islais Creek / Bayview and Mission Creek / Mission Bay
- Ongoing digital engagement, including feedback on waterfront-wide measures and Waterfront Resilience Story Maps
- Ongoing tenant engagement
- Youth engagement with youth-serving organizations that serve citywide youth



## FLOOD STUDY FIRST DRAFT OF ALTERNATIVES

Physical Measures Applied to the Central Waterfront





## FLOOD STUDY FIRST DRAFT OF ALTERNATIVES

Other Measures Considered in the Central Waterfront

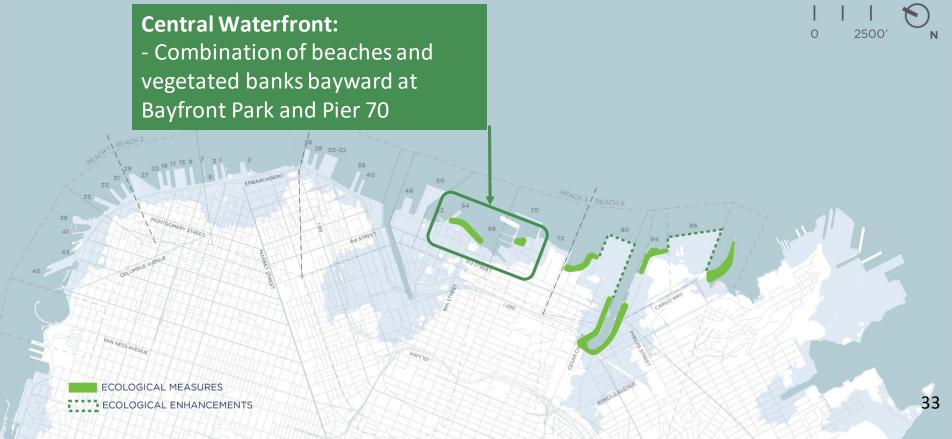




## FLOOD STUDY FIRST DRAFT OF ALTERNATIVES











#### **TODAY'S AGENDA**

#### **Presentation Overview**



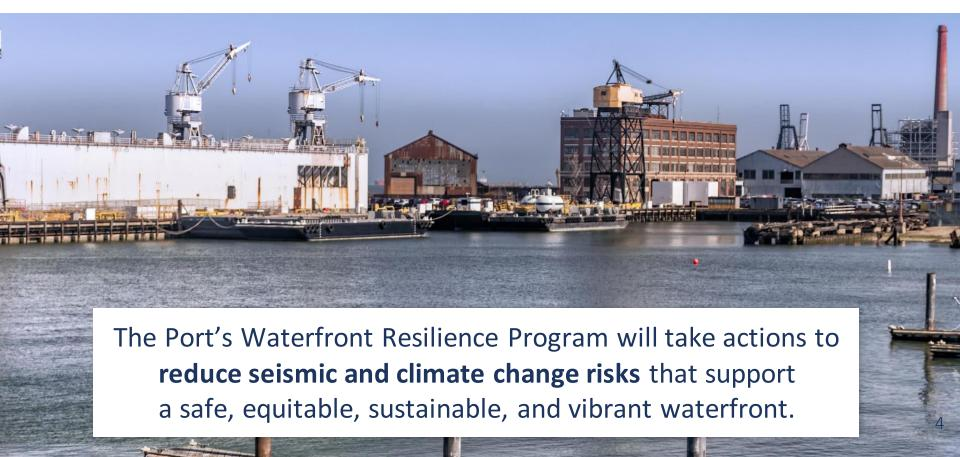
- Waterfront Resilience Program background
- Flood risk in Mission Creek / Mission Bay
- How can we reduce risk?
- Stakeholder engagement
- Next steps





# WATERFRONT RESILIENCE PROGRAM

**Goal Statement** 



#### WATERFRONT RESILIENCE PROGRAM DRAFT PRINCIPLES

Affirmed through Robust Community Engagement

- Prioritize life safety and emergency response
- Advance equity throughout the Waterfront Resilience Program, including through community and stakeholder engagement, planning, contracting, jobs and decision making
- Enhance and sustain economic and ecological opportunities









#### WATERFRONT RESILIENCE PROGRAM DRAFT PRINCIPLES CONTINUED

Affirmed through Robust Community Engagement

- Inspire an adaptable waterfront that:
  - Improves the health of the Bay
  - Ensures public access to the waterfront and historic places and an inviting waterfront for all
  - Protects and preserves historic and maritime resources
  - Provides opportunities for diverse families, businesses, and neighborhoods to thrive
- Lead a transparent, innovative, collaborative, and adaptive Resilience Program



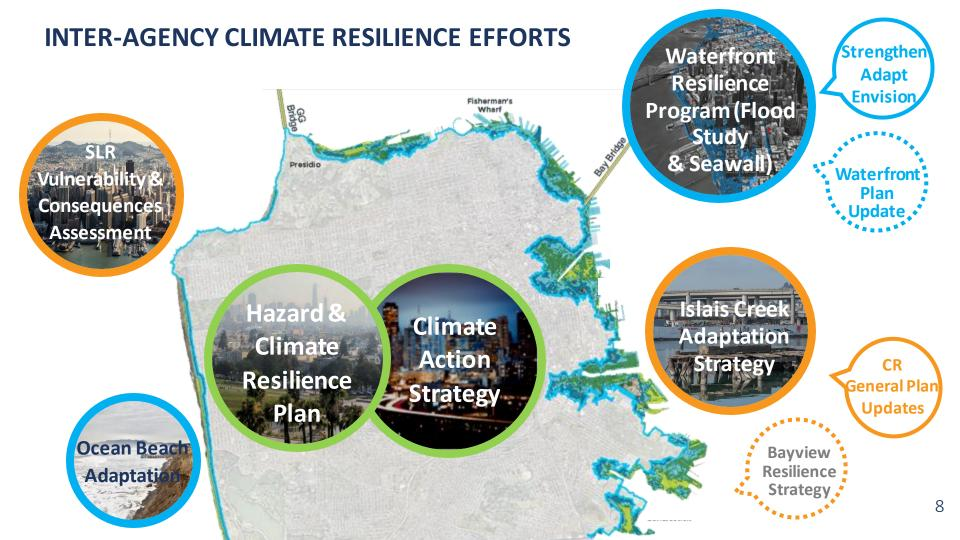






#### WATERFRONT RESILIENCE PROGRAM EFFORTS

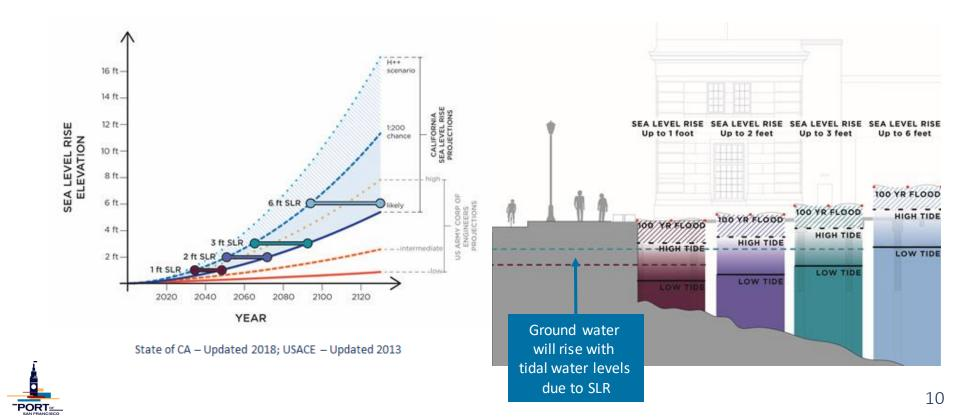






#### **FLOOD SCENARIOS**

# **Determining Risk Over Time**



# U.S. ARMY CORPS OF ENGINEERS (USACE) FLOOD RESILIENCY STUDY

Overview and Key Highlights



- Port is local sponsor of 5- to 6year study
- Flood risk assessment to identify near- mid- and longterm strategies to address shoreline and creek flooding and sea level rise
- Robust community and stakeholder input
- If the Federal government partners with the Port on a project, they will contribute 65% of its cost



#### STUDY WIDE ASSETS AT RISK

U.S. Army Corps of Engineers Flood Resiliency Study



#### At Risk:

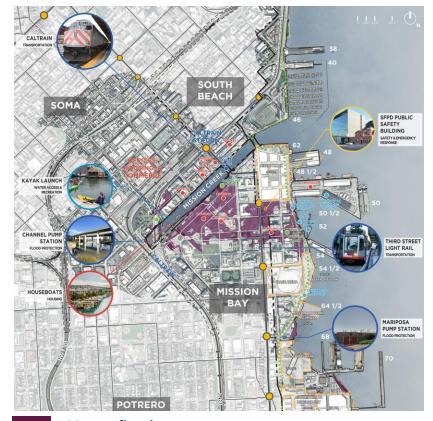
- 40 miles of roadway
- 25 miles of Muni & cable car track
- 11,000 jobs
- 13,500 residents, 58% people of color
- Wastewater functions for 580,000 residents

# **NEAR-TERM FLOOD RISK IN MISSION CREEK / MISSION BAY**

U.S. Army Corps of Engineers Flood Resiliency Study

Assets with current and nearterm flood risk include:

- Houseboats
- Channel & Mariposa Pump Stations
- Caltrain & Third Street Light Rail
- SFPD Public Safety Building
  - Kayak Launch



# MID- TO LONG-TERM FLOOD RISK IN MISSION CREEK / MISSION BAY

U.S. Army Corps of Engineers Flood Resiliency Study

Mid-to long-term flood risk includes:

- Third Street Bridge
- San Francisco Giants Ballpark
- UCSF Mission Bay
- Pier 70





#### FEEDBACK FROM "ASSET MAPPING" EXERCISE

# Mission Creek / Mission Bay Feedback



- Waterfront and Views
- Habitat
- Ballpark
- **Commercial Districts**
- Maritime
- Transportation
- Housing and Multi-**Use Developments**

What people love about the waterfront



- Mission Bay Hospital (UCSF)
- **Utilities** and Treatment Systems
- Maritime
- Transit
- Evacuation and **Emergency** Response, including **Police Facilities**



- Mission Bay Hospital (UCSF)
- **Transportation** Network
- Utilities/Treatment Systems/Pump Station
- Saltwater Inundation and Ecological Concerns
- Housing
- Evacuation/ Emergency Response










# **U.S ARMY CORPS OF ENGINEERS FLOOD RESILIENCY STUDY AREA**



# **HOW CAN WE REDUCE FLOOD RISK?**


#### Measures to Reduce Flood

and Policy Seawalls Levees **Raised Marine** Tide Gates **Structures Floodwalls Breakwaters Building Deployables Adaptations** Ecological **Ecological Marine Ecological** Aquatic **Ecological** Shorelines Structures **Features** Habitat



#### **HOW WILL WE DECIDE HOW TO REDUCE THE RISK?**

For Each of the 15 Subareas We Have Identified:



- Community, City, and Port priorities and characteristics
- Critical assets and facilities
- Shoreline conditions and character
- Feasible ways to reduce seismic and current and future flood risk




#### **HOW WILL WE DECIDE HOW TO REDUCE THE RISK?**

# Focused Array Themes













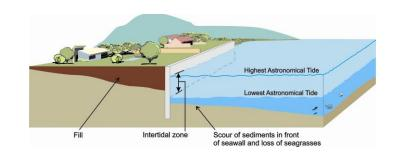


#### **HOW WILL WE DECIDE HOW TO REDUCE THE RISK?**

Process for Developing Alternatives and Strategies

Build upon community, City and Port priorities

Understand existing and future conditions and characteristics



 Use repetition or multiple iterations to test out measures and strategies and obtain input

Understand the above by ensuring everyone is at the table





#### FEEDBACK ON GEOGRAPHIC PROGRAM GOALS

Mission Creek / Mission Bay Feedback








- Reached 27,000+ people on Facebook and Twitter; received 125 survey responses spring-summer 2020
- Maintaining or increasing maritime access as a long-term priority
- Maintaining and expanding open spaces
- Protecting all housing types (i.e. houseboats and apartments) and prioritizing low-income housing
- **Not imposing costs** of expensive adaptations on homeowners
- Prioritizing safety and preparedness of district
- Supporting small and locally owned businesses



#### FEEDBACK ON GEOGRAPHIC PROGRAM GOALS CONT.

Mission Creek / Mission Bay Feedback







- Acknowledging, prioritizing, and protecting vulnerable populations to address social equity
- Adding specificity on how goals will be prioritized (i.e. preserving open spaces vs. adding homes)
- Restoring the shoreline with indigenous plants
- Continuing engagement along the Port's entire 7.5-mile jurisdiction, including reaching youth
- Including accountability as part of governance and coordination with City agencies



#### HOW THIS ENGAGEMENT EFFORT INFORMED THE WRP

# Community Input Helped Refine WRP

Community feedback affirmed focus on life safety & emergency response and offered ideas for evolving how we understand "inspiring an adaptable waterfront":

- Connecting
- Accessible
- Supporting jobs, housing, seniors & youth

2

Community feedback affirmed the Port goals and encouraged:

- Transparency
- Accountability
- Engagement
- Prioritize assets most loved by the community and most important to the city
- Select projects that responsibly use tax dollars

3

Community feedback on evaluation criteria affirmed the Port's key focus on life safety and disaster response

- "Put people first"
- Assets and services most prioritized: housing, disaster recovery facilities, utilities, and businesses
- Key focus on transportation assets





#### SOUTHERN WATERFRONT SEISMIC VULNERABILITY ASSESSMENT

Overview and Key Highlights



- Focus: All hazards, broad resilience (Equity, Environment, Economy)
- Implementation:
   Short, Medium, and Long-Term
- Lead Agency: Port of San Francisco



#### EMBARCADERO SEAWALL PROGRAM


# **Program Overview**



- Project Area: Fisherman's Wharf to Mission Creek
- Timing: 2017 to 2021 project planning followed by implementation / construction
- Focus: Seismic and flood risk associated with the Embarcadero Seawall
- Funding: \$425 million
   General Obligation Bond
   passed in November 2018



#### WATERFRONT RESILIENCE PROGRAM STEPS





#### **JOB AND CAREER OPPORTUNITIES**

Coming Soon...



#### **Job Opportunities May Include:**

- Pile Drivers
- Welders
- Laborers
- Cement Masons
- Operating Engineers
- Carpenters
- Painters
- Office Engineers
- Schedulers and Document Controls
- Construction Administrative



#### **SMALL & LOCAL BUSINESS CONTRACT OPPORTUNITIES**

Coming Soon...



# **Upcoming Contracts May Include:**

#### **Professional Services:**

- Engineering
- Design
- Environmental
- Planning

#### Construction

- Demolition
- Excavation
- Pavement and sidewalk removal
- Electrical



#### **UPCOMING COMMUNITY ENGAGEMENT**

Engagement Planned for Early 2021



- Meetings co-hosted with communitybased organizations in Mission Creek / Mission Bay and Islais Creek / Bayview
- Ongoing digital engagement, including feedback on waterfront-wide measures and Waterfront Resilience Story Maps
- Ongoing tenant engagement
- Youth engagement with youth-serving organizations that serve citywide youth



# FLOOD STUDY FIRST DRAFT OF ALTERNATIVES

Physical Measures Applied to the Central Waterfront



# Mission Bay identified measures include:

- Levee with banks to reduce erosion
- Raised pathway / Raised features
- Native, Vegetated Terraces

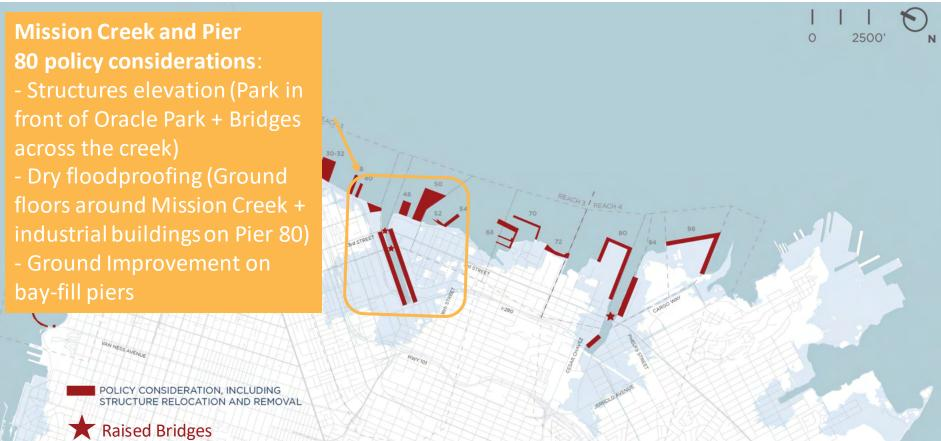


BREAKWATERS - EVALUATION IN

# FLOOD STUDY FIRST DRAFT OF ALTERNATIVES

Non-Structural Measures Applied to the Central Waterfront





# FLOOD STUDY FIRST DRAFT OF ALTERNATIVES





