

WATERFRONT RESILIENCE

Port of San Francisco / U.S. Army Corps Flood Study Mission Bay Community Meeting #1 Summary



MEETING OVERVIEW

- **Timing**: Thursday, March 7, 2019 from 5:30 to 7 PM
- Location: Mission Bay
 Conference Center at UCSF
 - Presentations:
 - Overview of Waterfront
 Resilience and the Port of San
 Francisco / U.S. Army Corps
 of Engineers Flood Study with
 Lindy Lowe, Port of San
 Francisco Resilience Program
 - Presentation of the Table Engagement around Assets and Services with Pamela Conrad, Senior Associate at CMG

COMMUNITY MEETING #1 OBJECTIVES



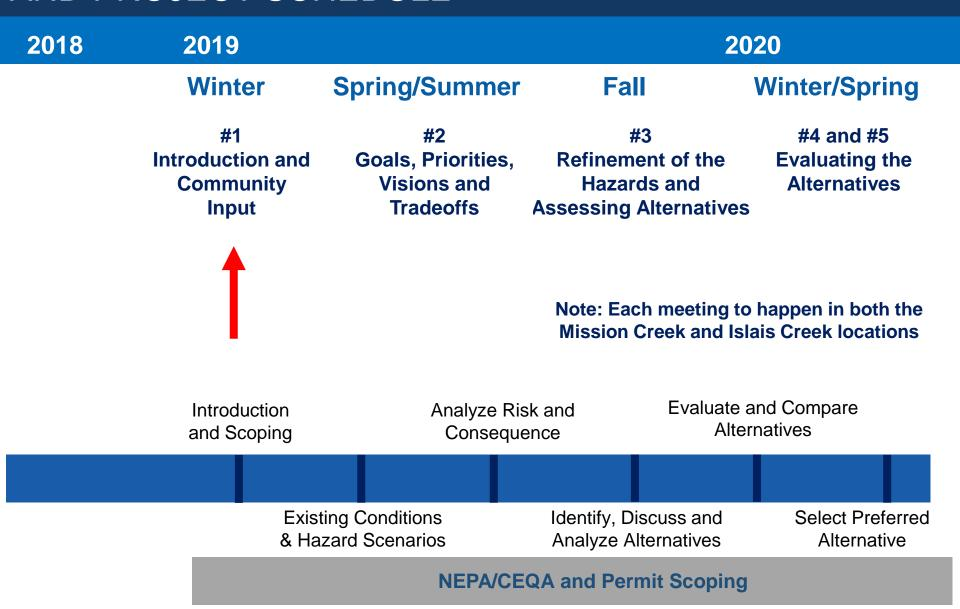
- 1. Informational: Learn about the Army Corps/Port of San Francisco Flood Study and related resilience projects and efforts
- 2. Participation and engagement:
 Engagement activity to better understand what is important/what people care about
- 3. Discussion: Discuss outcomes of engagement exercise and what it means for equity, environment, economy, community, City and regional issues, priorities, and opportunities

This meeting is designed to allow us to better understand the assets and services in the project area and identify what people care about, what they think is most important, what they are concerned about, and what this means to their lives.

FLOOD STUDY COMMUNITY MEETING AND PROJECT SCHEDULE









WATERFRONT RESILIENCE "GAME OF HAZARDS"

After the presentations, attendees joined Port staff for a mapping exercise and identified the following by placing stickers on the map.



What do you love most about the waterfront?



What assets are the most important to the city?



If disaster strikes, what is of the most concern?

What follows is an overview slide, summarizing the themes from the evening and then notes from each table. The bolded responses reflect the highest priorities.

SF WATERFRONT "GAME OF HAZARDS" GAME BOARD



AN OVERVIEW OF WHAT WE HEARD



- Waterfront and Views
- Recreation/Bay Trail
- Habitat
- Ballpark
- Commercial Districts
- Cultural Districts
- Maritime
- Transportation
- Housing and Multi-Use
 Developments



- Mission Bay Hospital (UCSF)
- Utilities and Treatment
 Systems
- Maritime
- Transit
- Evacuation and Emergency Response, including Police Facilities



- Mission Bay Hospital (UCSF)
- Transportation Network
- Utilities/Treatment
 Systems/Pump Station
- Saltwater Inundation and Ecological Concerns
- Housing
- Evacuation/Emergency
 Response



- Ballpark/Marina
- New Ferry
- Waterfront
- Bay Trail
- China Basin Park/Pier 48 Mission
 Rock




- Mission Bay Hospital (UCSF)
- Piers (underutilized)
- Pump Stations/Sewer/Public
 Services
- Lift Station
- Marine Vessel Landings
- Transit Lines and Bridges Evacuation Routes
- Water Emergency Transportation Authority (WETA)



- Evacuation/EmergencyResponse
- Medical services
- Pump stations
- Industrial
 Contamination/Pollution
- Clean Water Supply

TABLE #1 GAMEBOARD





- Ballpark
- South Beach Marina
- Habitat
- Bay Trail
- Recreation (Walking and Biking)



- Caltrain Mission Bay Hospital (UCSF)
- Utilities (Power and Water)
- Ballpark and Arena
- T-Line (Third Street Muni Rail)



- Access and Transportation
- Housing
- Mission Bay Hospital (UCSF)
- Recreation
- Streets and Traffic Flow
 Utility Infrastructure and
 Pump Stations/Sewer

TABLE #2 GAMEBOARD





- 4th Street Commerce District
- Bay Trail
- Mission Creek
- Filipino Cultural District
- Sixth Street Business Corridor




- T-Line (Third Street Muni Line)
- Third Street/Mission Creek
 Transportation Hub
- Mission Bay Hospital (UCSF)
- Third Street/Dogpatch Commerce
 District



- Caltrain Station
 (Townsend & 4th Street)
- Channel Pump Station
- **Evacuation Routes**

TABLE #3 GAMEBOARD





- Biking/Walking Trails and Parks
- Restaurants at 22nd-26th
 Streets
- Pier 70 Historic
- Art Studios
- Ballpark
- Bay Trail
- Historic Maritime
- Open Views/Vistas

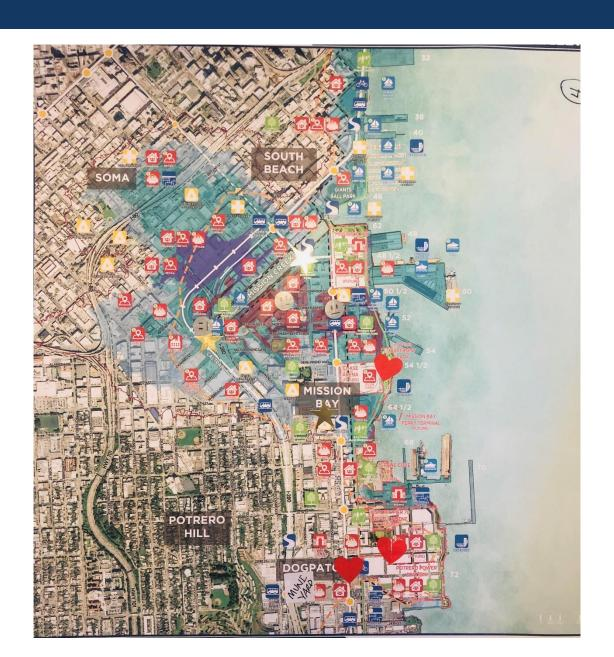


- Emergency Response
 Sewer/Wastewater Treatment
 Systems Transit
- Muni Yard



- Streets
- Utilities (End of Mission Creek)
- Housing New, Affordable

TABLE #4 GAMEBOARD





- Industrial/HistoricalSignificance HistoricLandscapes at Pier 70
- Mission Creek and Recreational Activities
- Pier 48/Mission Rock
- Bay Trail




- Emergency Response Facilities
- Police Department/Facilities (at •
 3rd St./Mission Rock)
 - Mission Bay Hospital (UCSF)



- **Blue Green Way Access**
- Transportation Network
- Access (Caltrain, Muni
- Lines, Bridges)
- Saltwater
 Inundation/Intrusion
 (Ecology Concern)
- Waterfront access

TABLE #5 GAMEBOARD





MEETING MATERIALS

Follow the links below to view the meeting presentations and other materials.

- Community Meeting Presentation
- Community Meeting Boards
- Flood Study Fact Sheet





Thank you.

We hope to see you at future community meetings!