



**PUBLIC MEETING 1** 

#### **ISLAIS CREEK ADAPTATION STRATEGY**

M

#### **ARMY CORPS FLOOD STUDY**











Thursday March 14, 2019 **Bayview Opera House** 

### MEETING AGENDA

- Opening Remarks and Welcome
- 2 Climate Hazards & Citywide Resilience
- 3 Army Corps Flood Study
- 4 Islais Creek Adaptation Strategy
- 5 Workshop Exercise
- Next Steps

## TONIGHT'S OBJECTIVES

#### **COMMUNITY MEETING 1**



### INFORMATION

Learn about the Army Corps Flood Study, Islais Creek Adaptation Strategy, and related resilience projects and efforts



### PARTICIPATION

Engagement exercise to better understand what is important to Bayview community



### DISCUSSION

Share outcomes of engagement exercise and what it means for equity, environment, economy, community, City and regional issues, priorities, and opportunities

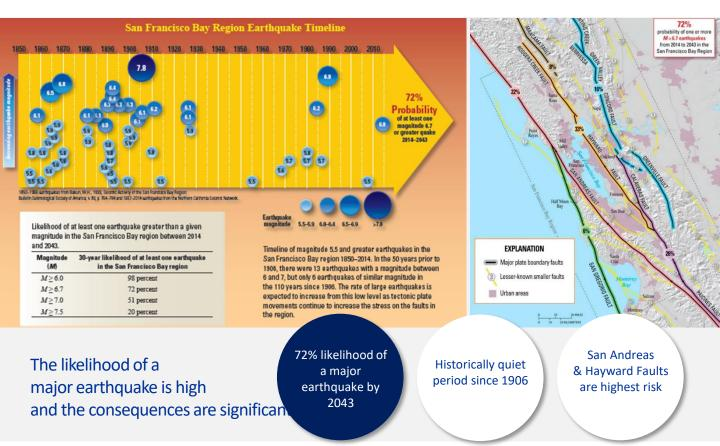




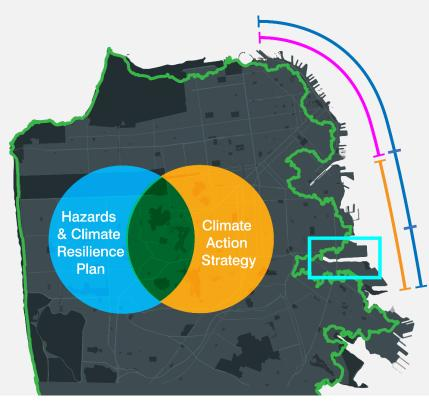


ISLAIS CREEK BAYVIEW COMMUNITY WATERFRONT RESILIENCE

### EARTHQUAKE HAZARD



## CITYWIDE RESILIENCE EFFORTS



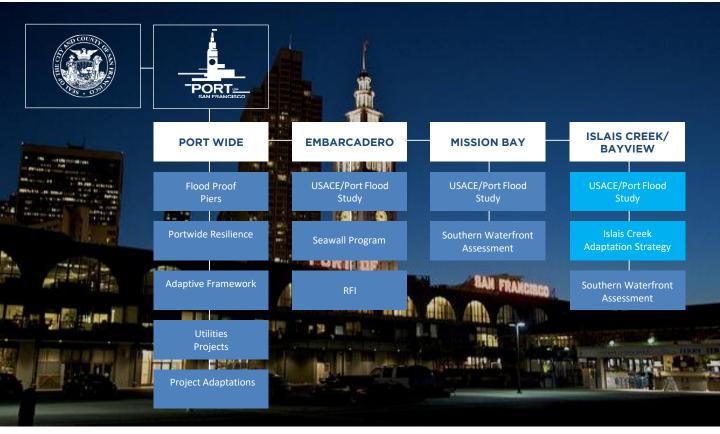
#### SHORELINE

- Sea Level Rise Action Plan
- Southern Waterfront Assessment
- Seawall Safety Program
- Army Corp of Engineers Flood Study
- Islais/Southeast Mobility Adaptation Strategy

#### CITYWIDE

- Climate Action Strategy
- Hazards and Climate Resilience Plan

### PORT RESILIENCE EFFORTS



# PORT RESILIENCE FRAMEWORK

#### Objective:

STRENGTHEN ELEMENT

Immediately implement highest priority disaster response and life safety projects along the Embarcadero Seawall

Planning and Implementation Horizon: 2018 - 2026

Priorities: Current Seismic & Flood Risk

Geographic Focus: Embarcadero Seawall

#### Objective:

ADAPT

ELEMENT

ADAPT TO

MID-

CENTURY

RISKS

Identify policies and projects that will result in a Port that is resilient to seismic and increasing flood risks and that can respond to changing priorities. Projects will be integrated into city, regional, and private actions, resulting in coordinated actions to increase waterfront resilience.

#### Planning and Implementation Horizon:

2018 - 2050, Plan updated every five vears

Priorities: Seismic Risk and Future Flood Risk

Geographic Focus: Entire Port Jurisdiction

#### Objective:

**ENVISION** 

ELEMENT

ENVISION

THE

WATERFRONT

IN 2100

Develop visions that can respond to remaining seismic risk and increasing flood risks and have an ongoing public conversation about the trade-offs of different options.

#### Planning and Implementation

Horizon: 2018 - 2100, Vision Element updated every 10 years

#### Priorities:


Seismic Risk and Future Flood Risk

Geographic Focus: Entire Port Jurisdiction



STRENGTEN THE SEAWALL FOR PUBLIC SAFETY

# **RESILIENCE PROJECTS SCOPE AND SCALE EXAMPLE**





Efforts Underway Across Scales, Hazards & Assets



#### CITYWIDE PLANS & STRATEGIES

- Sea Level Rise Action Plan (Vulnerability & Consequence Analysis) Hazards & Climate Resilience Plan
  - Thazarda a chimate ricamence r
- Climate Action Strategy

#### SHORELINE ASSESSMENTS & PROJECTS

- Southern Waterfront Assessment
- Embarcadero Seawall Program
- USACE/Port Flood Study
- Islais/Southeast Mobility Adaptation Strategy
- Ocean Beach Implementation

### **PROJECT RESILIENCE**

### PIER 70

adaptatio

- Mixed use development with 3000 homes, nine acres of parks
- Accommodates up to six feet of sea level rise
- Generates an estimated \$88 million to be used for

### **PROJECT RESILIENCE**

### HERON'S HEAD LIVING SHORELINE

- Stabilize the southern shoreline of the park against ongoing erosion and subsidence
- Enhance biodiversity and ecological function of the site
- Enable the wetlands and park to adapt to a moderate amount of sea level rise through approximately 2050

## **RESILIENCE EFFORTS AT ISLAIS CREEK**



Army Corps Flood Sturbod Risk, Protecting assets in the Federal Interest and Identifying local priorities, Potential to qualify for Federal Construction \$

Implementation: Short, Medium and Long-Term



Planning



Southern Waterfront Assessment

Focus: All hazards, broad resilience (Equity, Environment, Economy)

Implementation: Short, Medium and Long-Term







Islais Creek Adaptation Strategy

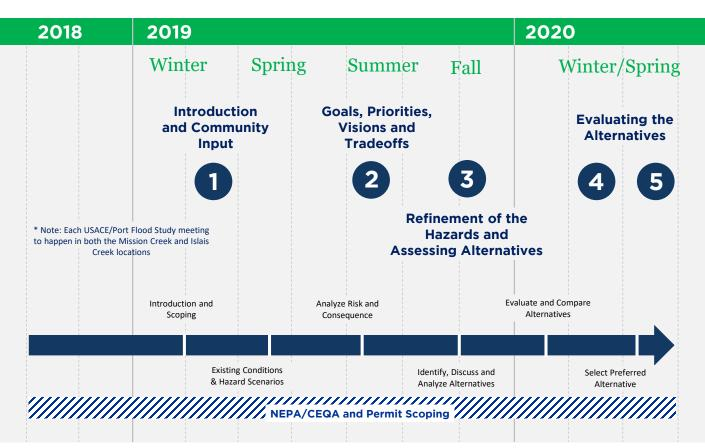
Focus: Reliable Transportation Systems, Social Equity

Implementation: Short, Medium and Long-Term





### ISLAIS CREEK ADAPTATION STRATEGY PLANNING & ENGAGEMENT



### FLOOD STUDY PUBLIC ENGAGMENT



# Public engagement and participation is how we get to a plan and a project.

Opportunities for participation will include community meetings held in adjacent neighborhoods, online engagement, and other activities throughout the study period.

Communities, businesses, and interested parties will be asked to

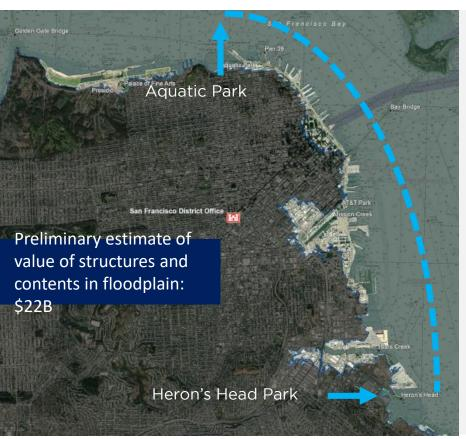
- FLOOD RISK REDUCTION for community assets, resources, and critical infrastructure.
- INVESTMENT in flood risk management and approaches that also achieve benefits for

community, environment.

ISLAIS CREEK BAYVIEW COMMUNITY WATERFRONT RESILIENCE

### FLOOD STUDY AREA





Approximately 7½ miles of waterfront between Aquatic Park (to the North) and Heron's Head Park (to the South)\*

- Area based on preliminary assessment of coastal flood risk
- Significant cultural, historic and maritime assets
- Critical public infrastructure, including local and regional transit (above ground, below ground, and ferries) and wastewater treatment
- Dense residential, commercial, and industrial

## FLOOD STUDY OVERVIEW





Approximately three to five year study (2018-2022) of flood risk along the San Francisco Bay shoreline which includes

- Army Corps experience and expertise
- Funding for the assessment of flood risk and the identification of a preferred alternative that becomes eligible for Federal funding
- A requirement to identify risks to Federal interest, which drives the project REEK that can be funded RESILIENCE

### FLOOD STUDY GOALS

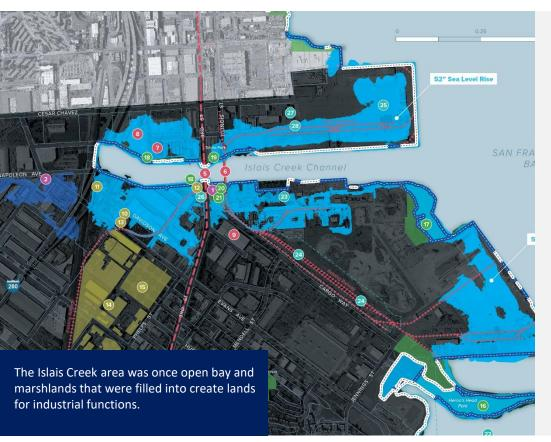




- Better understand
   current and future flood
   risk along San Francisco's
   Bayside shoreline
- Identify alternatives to reduce flood risk
- Engage the public and other stakeholders to identify priorities for the Flood Study
- Create opportunities for funding for flood risk reduction projects

### UNDERSTANDING THE HAZARDS AT ISLAIS

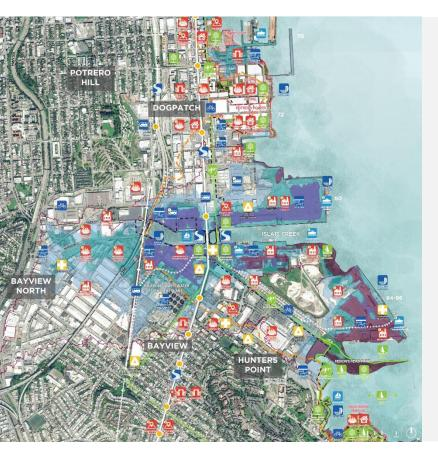
Planning Ports US Army Corps of Engineers Seminary Corps



EARTHQUAKE RISK **Evaluate existing** information to develop an understanding of the seismic risk, including ground shaking and liquefaction in the project area. **FLOOD RISK** Evaluate extent of coastal flood hazard to estimate damage to exposed assets.

### **UNDERSTANDING ASSETS &** SERVICES AT ISLAIS





The Port and the Army Corps are collecting information on existing assets with City agencies, partners and community stakeholders

#### **INFRASTRUCTURE**



#### **URBAN AND CULTURAL**



#### PARKS AND ECOSYSTEMS









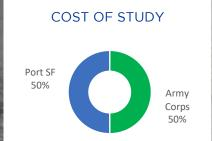
#### **DISASTER RESPONSE**

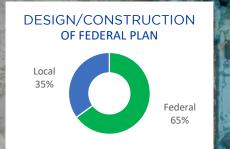




### FLOOD STUDY FUNDING







Locally preferred plan can be selected, City/Port pays extra cost



Recommendations for funding the selected alternative will be made in the final Army Corps recommendation to Congress in 2022 or later.





# FLOOD STUDY OUTCOMES



- A refined understanding of the hazards
- A refined understanding of the assets and services at risk and the consequences of disruption and damage
- Engagement with stakeholders to define goals, priorities and issues

- Education and outreach
- Identification of risk reduction alternatives
- Selection of a preferred alternative
- Federal expertise and possible funding for that preferred alternative

### FLOOD STUDY PUBLIC ENGAGMENT



### **MEETING 1**

# Let's build this together!

Learn about the project and provide input on study priorities. Share how you want to stay engaged. MEETING 2

# Shape study goals!


Review draft goals based on participation from Meeting 1 and a discuss how goals could guide near, mid and long term alternatives.

### MEETING 3

### Envision alternatives!

Begin to envision alternatives for addressing the flood risk and prioritize action based on risk and the priorities identified in the first two meetings.

There will be other opportunities for engagement, including meetings in the field, tours and charrettes. Your suggestions are welcome!



### OPPORTUNITIES TO ENGAGE IN RESILIENCE EFFORTS

- MAP THE WATERFRONT ASSETS! sfseawall.com
- OUTREACH
  - Waterfront Resilience Webinar
     Wednesday March 27
     1 - 1:30 PM
- Let us know where we should gocommunity events, meetings, organizations
- Let us know how you want to engage-field visits, smaller technical or policy briefings, hosting or participating in community led events

## **RESILIENCE EFFORTS AT ISLAIS CREEK**



# ISLAIS CREEK ADAPTATION STRATEGY GOALS

Develop strategies for a resilient, safe, and reliable multimodal transportation system that accommodates projected population and job growth



Prioritize Actions for near, mid, and longterm implementation



Engage community members, especially those who are vulnerable and disadvantaged, in all phases of the project to ensure that local expertise is included



Identify other co-benefits such as increased wildlife habitat, ecosystem functions, and expanded open space



Produce both site-specific district-wide strategies



Identify other co-benefits such as more jobs, and of greater diversity, in the project area

# **ISLAIS CREEK ADAPTATION STRATEGY**

### PLANNING & ENAGEMENT

Workshop #1: Mapping Assets: March 2019
Workshop #2: Establish Adaptation Goals, Priorities, and Tradeoffs: Summer 2019
Refinement of the Hazards and Assessing Alternatives: Fall 2019
Workshop #3: Develop District-Scale Design Alternatives: Winter 2020
Workshop #4: Adaptation Designs for Specific Sites: Winter 2021

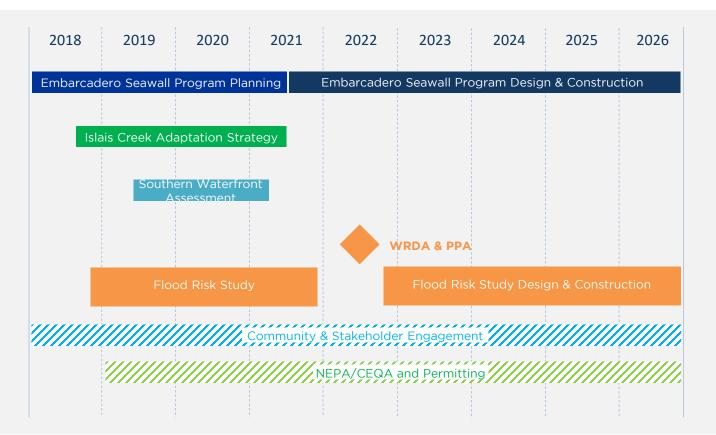
Youth Engagement: Spring 2019, Fall 2019, Spring 2020

Community Ambassador Working Groups: Summer 2019 – Fall 2020


Other engagement opportunities TBD




## **RESILIENCE EFFORTS: TIMELINE**



### **RELEVANT STUDIES AND PROJECTS**







#### ODDIAN KORD

#### PIER 70: CRANE COVE PARK AND PIER 70 WATERFRONT PARK

Crane Cove Public Park, Port of SF The design accorrected site of diversity SR by reconclusion gains provides of the shortless for Randole recession and habitat user, as well as intelling online of the site. The simped high to recalize positions of the site. The simped hight or before them shorely adaptive to anying this and the northerm shorely in providents.





Her 70 Special Use District (SUD) he SUD is instructive waterfront planning provides safe wait practicative public anyonemit of the Baybone while accommodative potential users SUR conditions. The design incorporates usering of teaching is a series on the processor pacific use conditions. Based on the processor of hing with the Bay and Transport reteat a







# THANK YOU



Plan Francisco Planning

Robin Abad Islais Creek Project Manager San Francisco Planning Dept.

robin.abad@sfgov.org sfplanning.org/projects/islais



Lindy Lowe Port Resilience Officer Port of San Francisco

lindy.lowe@sfport.org sfport.com

白井山山



Flood Study Assets & Community Engagement Exercise Islais CreekCommunity Meeting March 13th, 2019

## FLOOD HAZARD: SEA LEVEL RISE

Sea Level is on the rise & we're running out of time!

History:

8 inches from 1900 to 2000

### Future:

- 1 to 2 feet by 2050 (CCSF 2016)
- 3 to 5.5 feet by 2100 (CCSF 2016)
- New CA guidance up to 10 ft by 2100 (H++)

# FLOOD HAZARD ZONES: Current (6 inches of SLR)



CURRENT (2019 - 2030)

### Immediate Flood Hazards:

- Parts of Mission Bay
- Pier 96
- Heron's Head Park

# FLOOD HAZARD ZONES: Near Term (Up to 1 foot of SLR)



CURRENT (2019 - 2030)

NEAR (2030 - 2050)

### **Near Term Flood Hazards:**

- CalTrain King Street Station Yard
- Pier 80
- Islais Creek Industries

# FLOOD HAZARD ZONES: *Mid-Term* (*Up to 3 feet of SLR*)

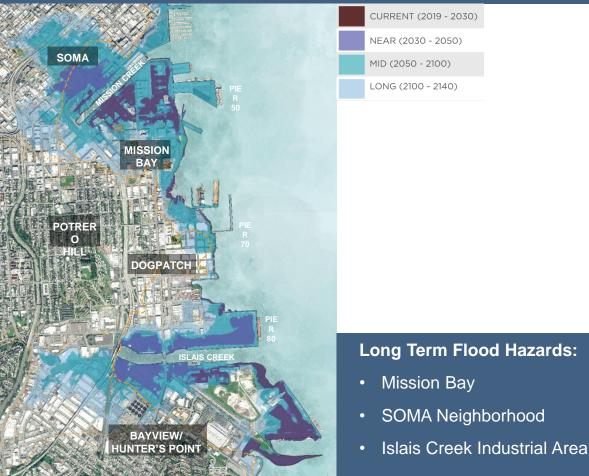




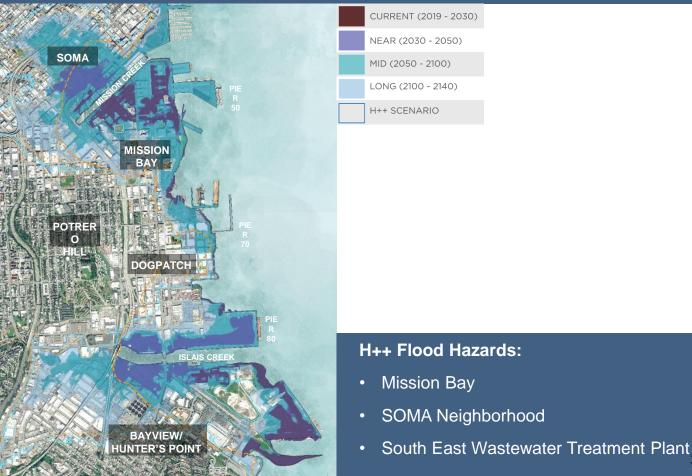
### Mid Term Flood Hazards:

- Mission Bay
- SOMA Neighborhood
- Islais Creek Industrial Area

# FLOOD HAZARD ZONES: Long-Term (Up to 5.5 feet of SLR)

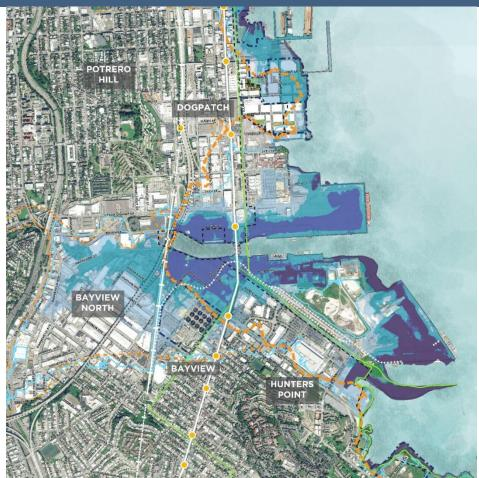


# FLOOD HAZARD ZONES: *H*++ *Scenario* (*Up to 10 feet of SLR*)



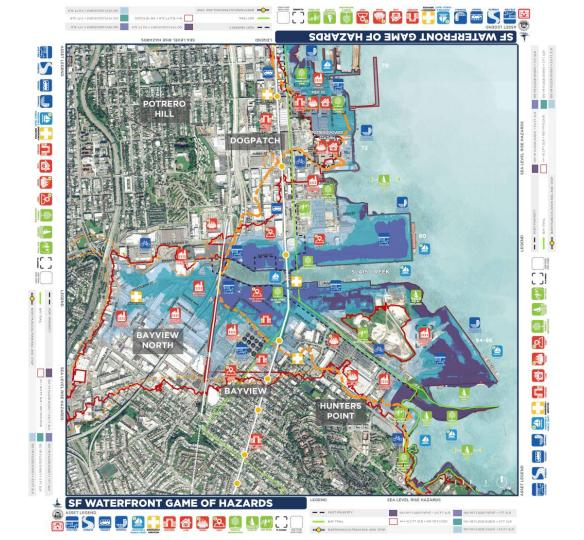
### WHAT'S OUT THERE AND WHAT'S AT STAKE?

### SAN FRANCISCO'S SOUTERN WATERFRONT: ISLAIS CREEK



### SAN FRANCISCO'S SOUTERN WATERFRONT: ISLAIS CREEK





# INFRASTRUCTURE





## INFRASTRUCTURE



## INFRASTRUCTURE



# **URBAN AND CULTURAL**









# **URBAN AND CULTURAL**













# PARKS AND ECOSYSTEMS

HABITAT



## PARKS AND ECOSYSTEMS





PARKS



HABITAT



# MARITIME ASSETS

## MARITIME ASSETS



MARITIME & PUBLIC TRUST











### THE GAME



## STEP 1: STUDY THE MAP



### STEP 1: AND TELL US WHAT WE MISSED



### 5 min

## STEP 2: SAY WHAT YOU LOVE ABOUT THE CREEK AND SHORELINE



# STEP 2: SAY HOW YOU USE THIS AREA / WHAT BRINGS YOU HERE



## STEP 2: AND WHAT IS MOST IMPORTANT TO THE CITY



### STEP 2: DECIDE WHAT YOU LOVE THE MOST AS A GROUP



### STEP 2: DECIDE WHAT YOU LOVE THE MOST AS A GROUP

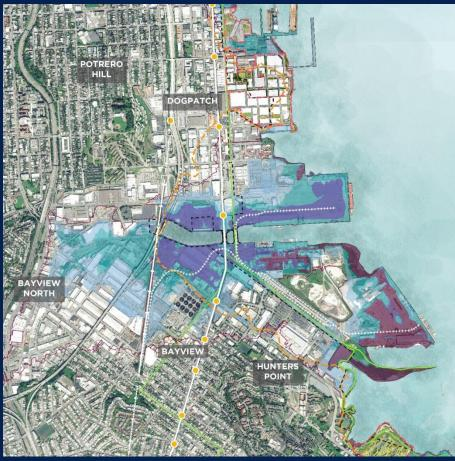


### STEP 2: AND WHAT'S MOST IMPORTANT TO THE CITY



#### 3 min

### **STEP 3: CONSIDER FLOODING**



## ... SHARE WHAT CONCERNS YOU THE MOST



10 min

## STEP 3: DECIDE AS A GROUP WHAT CONCERNS YOU THE MOST




## STEP 3: DECIDE AS A GROUP WHAT CONCERNS YOU THE MOST



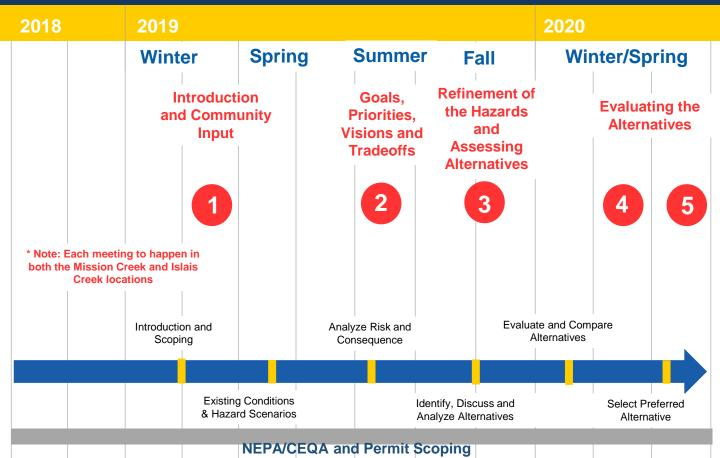
#### 3 min

## STEP 4: REPORT OUT



# FLOOD STUDY COMMUNITY MEETING AND PROJECT SCHEDULE





### RULES OF THE GAME

- Be a polite fellow citizen and listener
- Recognize that this is a game
- Follow the instructions and guidance of your facilitator
- Next meeting focus on detailed strategies this is high level
- Have fun!

### TIME TO FORM GROUPS



AWESOME!